

Date: October 2013

SEA\_T\_2464

Changes to SEA Overlay

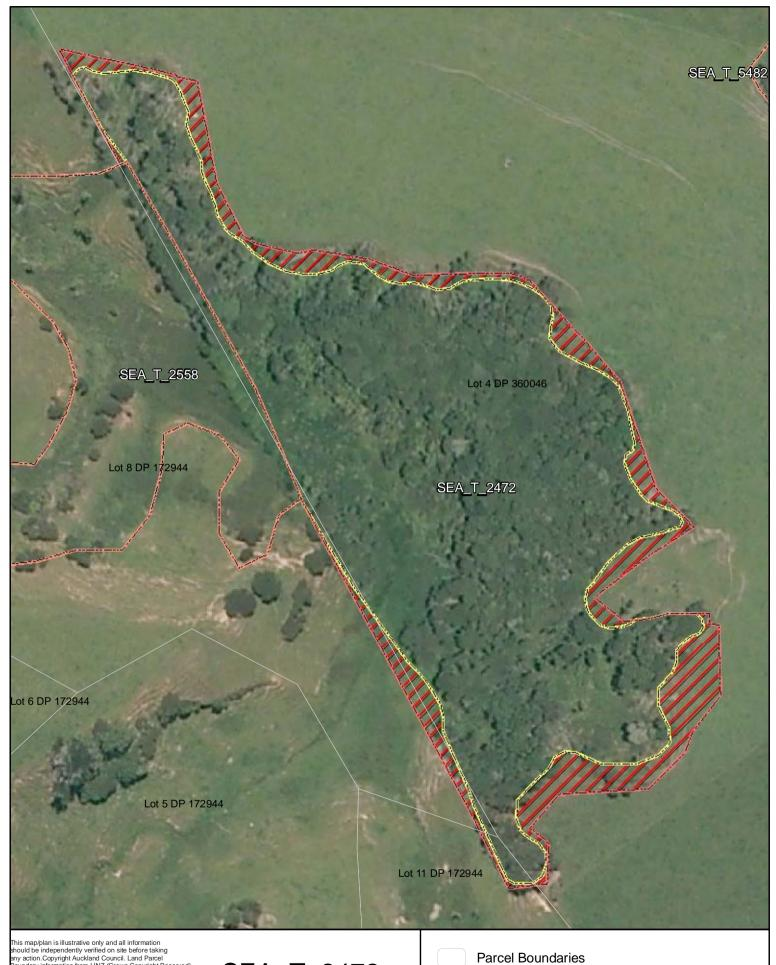
A4 @ 1:3,694

SEA Overlay - Notified Version

Proposed revised SEA boundary

SEA area recommended for exclusion





Date: October 2013

SEA\_T\_2472

Changes to SEA Overlay

A4 @ 1:1,299

SEA Overlay - Notified Version

Proposed revised SEA boundary

SEA area recommended for exclusion





Date: October 2013

SEA\_T\_2475

Changes to SEA Overlay

A4 @ 1:417

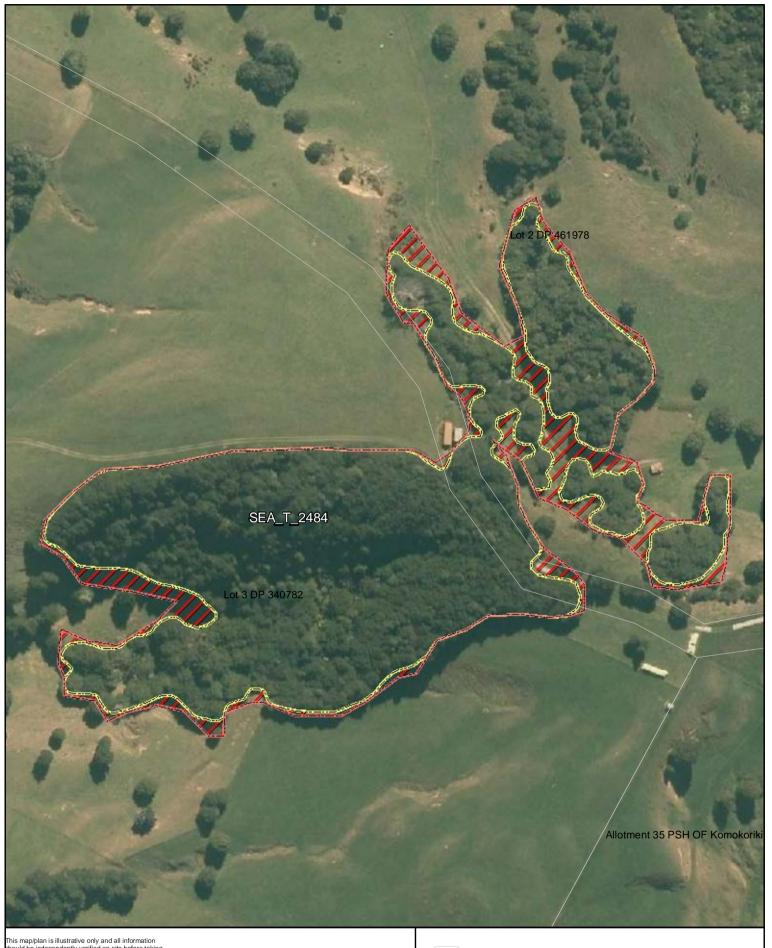
Parcel Boundaries

SEA Overlay - Notified Version

Proposed revised SEA boundary

SEA area recommended for exclusion





Date: October 2013

SEA\_T\_2484

Changes to SEA Overlay

A4 @ 1:2,263

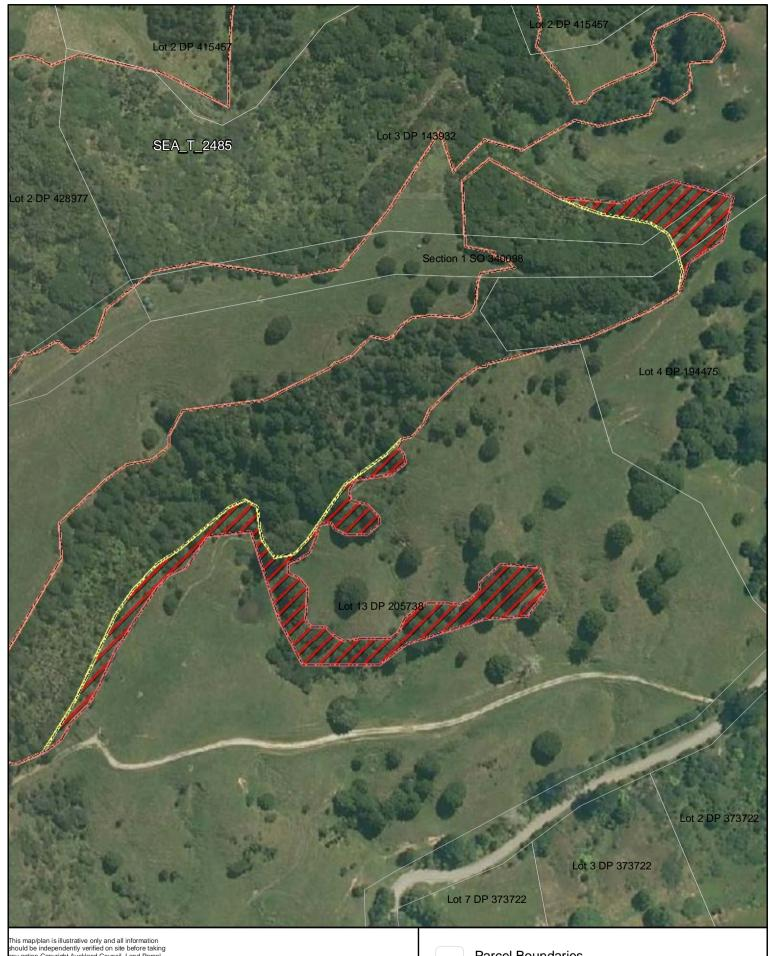
Parcel Boundaries

SEA Overlay - Notified Version

Proposed revised SEA boundary

SEA area recommended for exclusion





SEA\_T\_2485

Changes to SEA Overlay

A4 @ 1:2,036

Parcel Boundaries

SEA Overlay - Notified Version

Proposed revised SEA boundary

SEA area recommended for exclusion

Coast Boundary MHWS10



Date: October 2013



Date: October 2013

SEA\_T\_2491

Changes to SEA Overlay

A4 @ 1:3,263

SEA Overlay - Notified Version

Proposed revised SEA boundary

SEA area recommended for exclusion





Date: October 2013

SEA\_T\_2493

Changes to SEA Overlay

A4 @ 1:6,550

SEA Overlay - Notified Version

Proposed revised SEA boundary

SEA area recommended for exclusion





Date: October 2013

SEA\_T\_2496a

Changes to SEA Overlay

A4 @ 1:1,696

Parcel Boundaries

SEA Overlay - Notified Version

Proposed revised SEA boundary

SEA area recommended for exclusion





Date: October 2013

SEA\_T\_2500c

Changes to SEA Overlay

A4 @ 1:1,980

Parcel Boundaries

SEA Overlay - Notified Version

Proposed revised SEA boundary

SEA area recommended for exclusion





Date: October 2013

SEA\_T\_2504

Changes to SEA Overlay

A4 @ 1:892

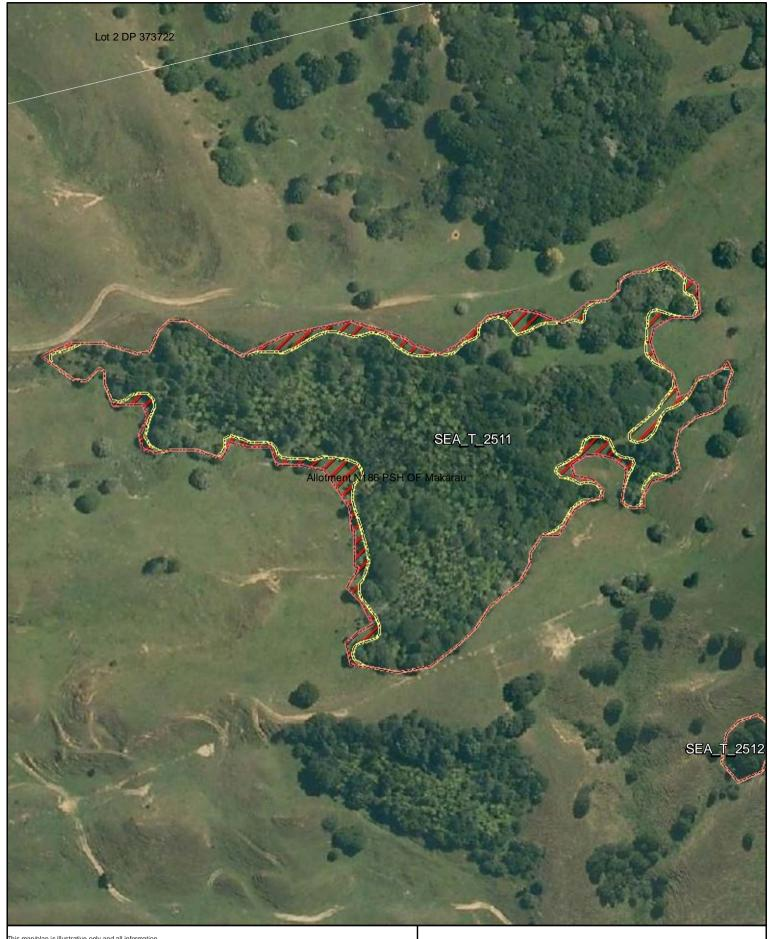
Parcel Boundaries

SEA Overlay - Notified Version

Proposed revised SEA boundary

SEA area recommended for exclusion





Date: October 2013

SEA\_T\_2511

Changes to SEA Overlay

A4 @ 1:2,132

Parcel Boundaries

SEA Overlay - Notified Version

Proposed revised SEA boundary

SEA area recommended for exclusion





Date: October 2013

SEA\_T\_2514

Changes to SEA Overlay

A4 @ 1:3,667

Parcel Boundaries

SEA Overlay - Notified Version

Proposed revised SEA boundary

SEA area recommended for exclusion





Date: October 2013

SEA\_T\_2518

Changes to SEA Overlay

A4 @ 1:1,137

Parcel Boundaries

SEA Overlay - Notified Version

Proposed revised SEA boundary

SEA area recommended for exclusion





Date: October 2013

SEA\_T\_2524

Changes to SEA Overlay

A4 @ 1:2,139

SEA Overlay - Notified Version

Proposed revised SEA boundary

SEA area recommended for exclusion





Date: October 2013

SEA\_T\_2526

Changes to SEA Overlay

A4 @ 1:2,636

SEA Overlay - Notified Version

Proposed revised SEA boundary

SEA area recommended for exclusion





Date: October 2013

SEA\_T\_2527

Changes to SEA Overlay

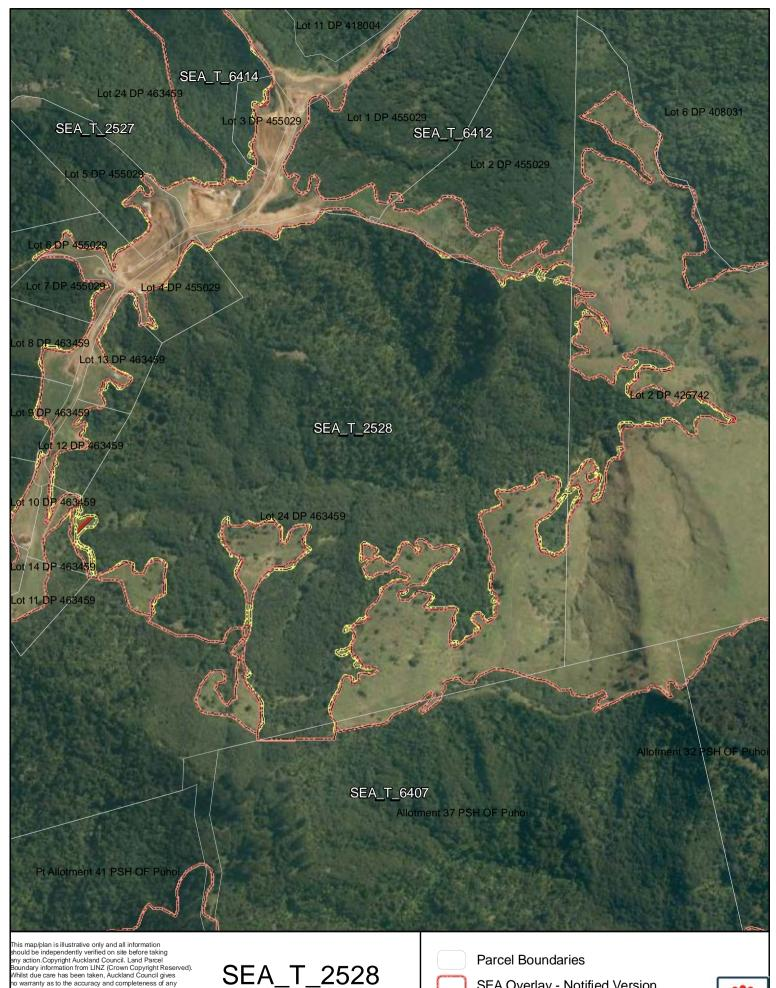
A4 @ 1:4,562

SEA Overlay - Notified Version

Proposed revised SEA boundary

SEA area recommended for exclusion





Date: October 2013

Changes to SEA Overlay

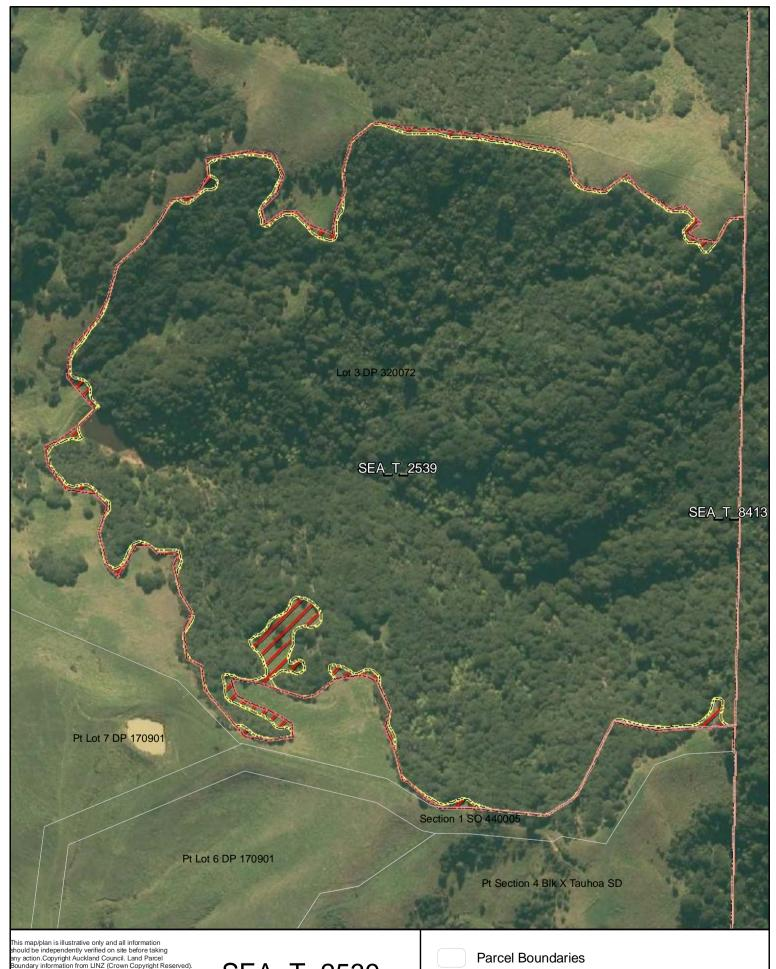
A4 @ 1:6,505

SEA Overlay - Notified Version

Proposed revised SEA boundary

SEA area recommended for exclusion





Date: October 2013

SEA\_T\_2539

Changes to SEA Overlay

A4 @ 1:2,901

SEA Overlay - Notified Version

Proposed revised SEA boundary

SEA area recommended for exclusion





Date: October 2013

SEA\_T\_2546

Changes to SEA Overlay

A4 @ 1:453

Parcel Boundaries

SEA Overlay - Notified Version

Proposed revised SEA boundary

SEA area recommended for exclusion





Date: October 2013

SEA\_T\_2569

Changes to SEA Overlay

A4 @ 1:2,777

SEA Overlay - Notified Version

Proposed revised SEA boundary

SEA area recommended for exclusion





Date: October 2013

SEA\_T\_2574

Changes to SEA Overlay

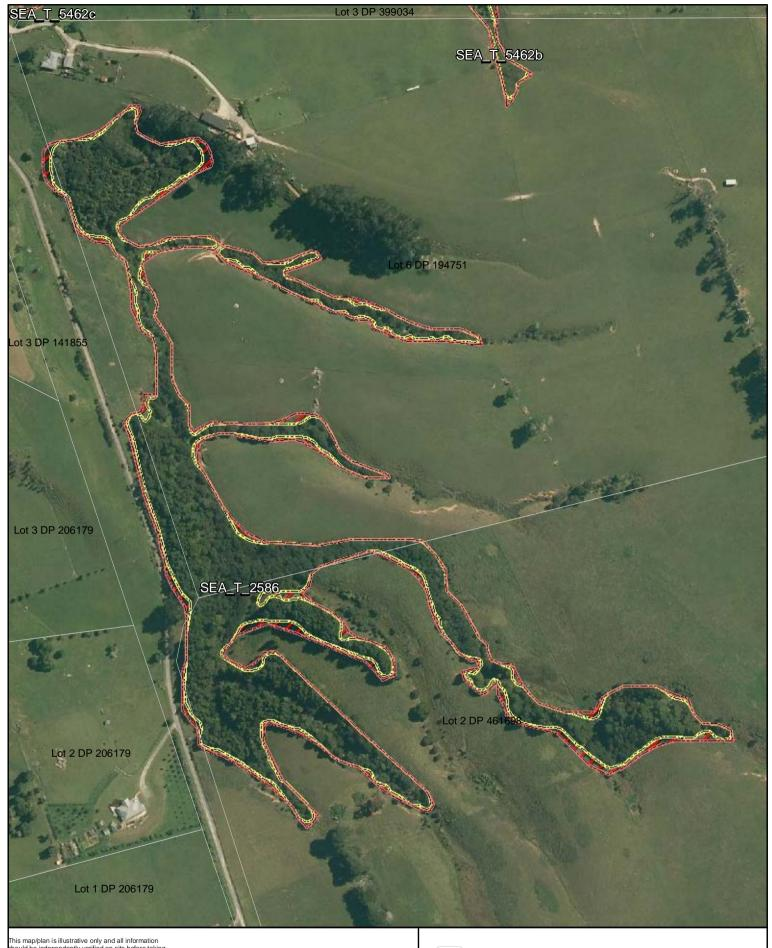
A4 @ 1:3,345

SEA Overlay - Notified Version

Proposed revised SEA boundary

SEA area recommended for exclusion





Date: October 2013

SEA\_T\_2586

Changes to SEA Overlay

A4 @ 1:3,383

Parcel Boundaries

SEA Overlay - Notified Version

Proposed revised SEA boundary

SEA area recommended for exclusion





Date: October 2013

SEA\_T\_2589

Changes to SEA Overlay

A4 @ 1:3,456

Parcel Boundaries

SEA Overlay - Notified Version

Proposed revised SEA boundary

SEA area recommended for exclusion





Date: October 2013

SEA\_T\_2590

Changes to SEA Overlay

A4 @ 1:3,263

**Parcel Boundaries** 

SEA Overlay - Notified Version

Proposed revised SEA boundary

SEA area recommended for exclusion Coast Boundary MHWS10





Date: October 2013

SEA\_T\_2592

Changes to SEA Overlay

A4 @ 1:725

Parcel Boundaries

SEA Overlay - Notified Version

Proposed revised SEA boundary

SEA area recommended for exclusion





Date: October 2013

SEA\_T\_2592b

Changes to SEA Overlay

A4 @ 1:739

Parcel Boundaries

SEA Overlay - Notified Version

Proposed revised SEA boundary

SEA area recommended for exclusion





Date: October 2013

SEA\_T\_2592c

Changes to SEA Overlay

A4 @ 1:905

Parcel Boundaries

SEA Overlay - Notified Version

Proposed revised SEA boundary

SEA area recommended for exclusion





Date: October 2013

SEA\_T\_2593

Changes to SEA Overlay

A4 @ 1:1,943

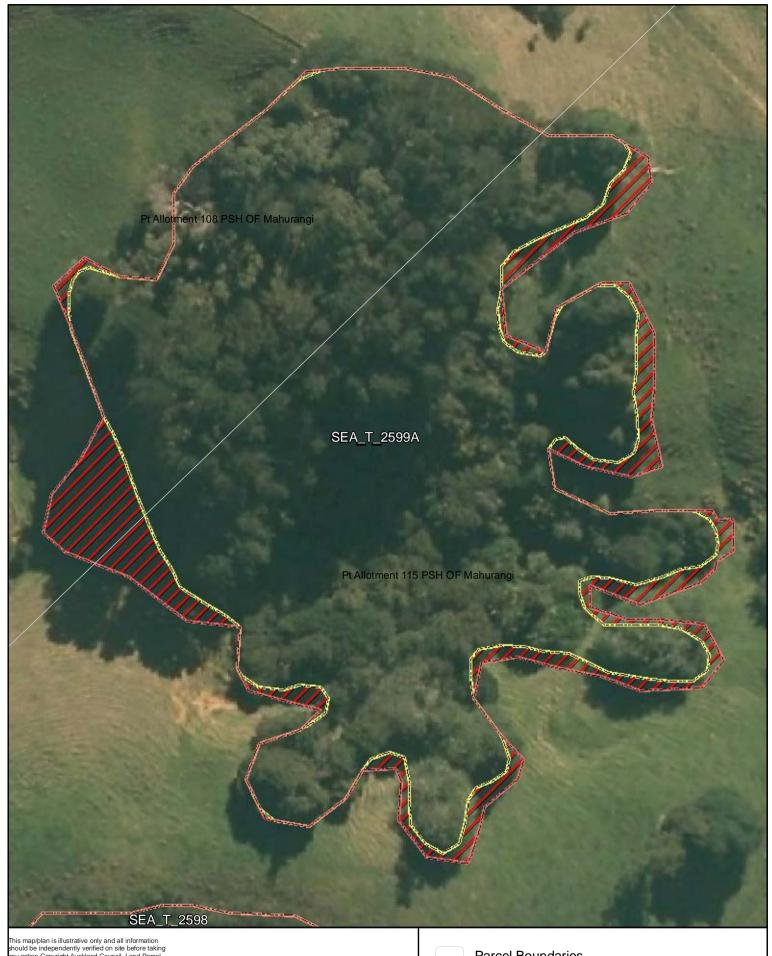
Parcel Boundaries

SEA Overlay - Notified Version

Proposed revised SEA boundary

SEA area recommended for exclusion





Date: October 2013

SEA\_T\_2599A

Changes to SEA Overlay

A4 @ 1:922

Parcel Boundaries

SEA Overlay - Notified Version

Proposed revised SEA boundary

SEA area recommended for exclusion





Date: October 2013

SEA\_T\_2599B

Changes to SEA Overlay

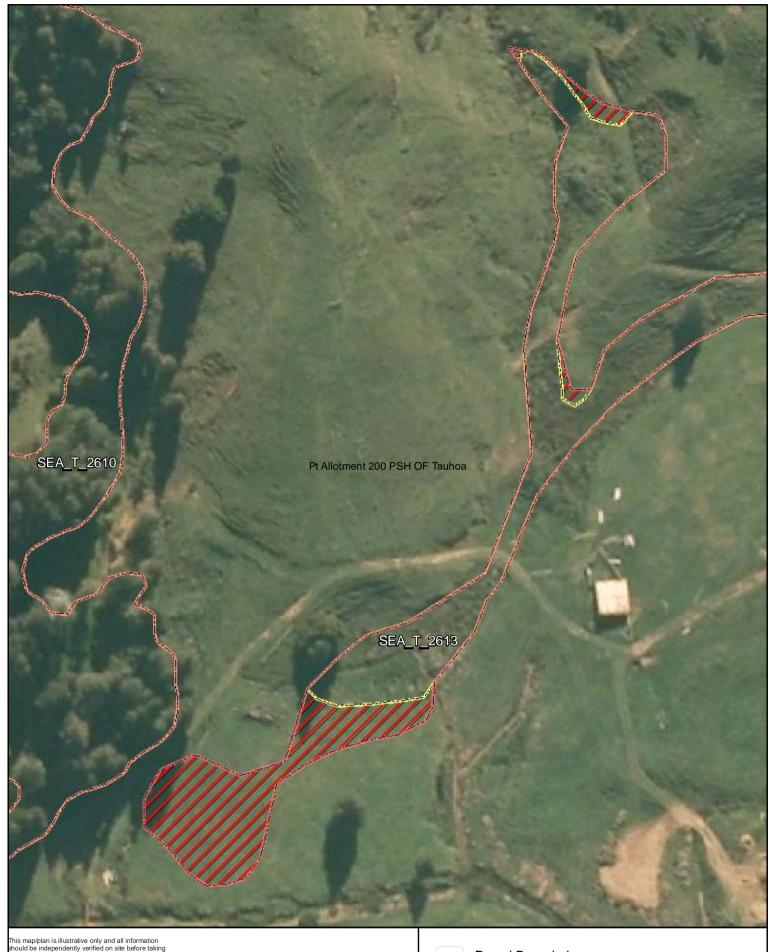
A4 @ 1:2,825

SEA Overlay - Notified Version

Proposed revised SEA boundary

SEA area recommended for exclusion





Date: October 2013

SEA\_T\_2613

Changes to SEA Overlay

A4 @ 1:894

Parcel Boundaries

SEA Overlay - Notified Version

Proposed revised SEA boundary

SEA area recommended for exclusion





Date: October 2013

SEA\_T\_2622

Changes to SEA Overlay

A4 @ 1:1,522


Parcel Boundaries

SEA Overlay - Notified Version

Proposed revised SEA boundary

SEA area recommended for exclusion Coast Boundary MHWS10





Date: October 2013

SEA\_T\_2626

Changes to SEA Overlay

A4 @ 1:816

Parcel Boundaries

SEA Overlay - Notified Version

Proposed revised SEA boundary

SEA area recommended for exclusion





Date: October 2013

SEA\_T\_2626a

Changes to SEA Overlay

A4 @ 1:805

Parcel Boundaries

SEA Overlay - Notified Version

Proposed revised SEA boundary

SEA area recommended for exclusion





SEA\_T\_2639

Changes to SEA Overlay

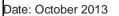
A4 @ 1:1,548

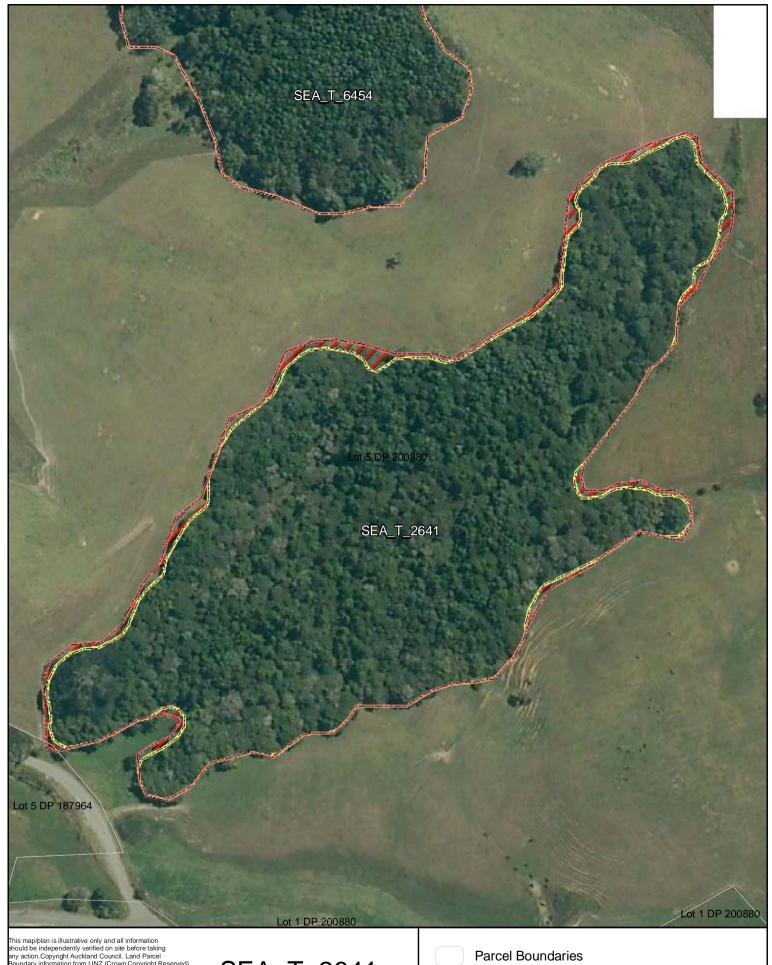
Parcel Boundaries

SEA Overlay - Notified Version

Proposed revised SEA boundary

SEA area recommended for exclusion





Date: October 2013

SEA\_T\_2641

Changes to SEA Overlay

A4 @ 1:1,676

SEA Overlay - Notified Version

Proposed revised SEA boundary

SEA area recommended for exclusion





Date: October 2013

SEA\_T\_2649

Changes to SEA Overlay

A4 @ 1:1,342

Parcel Boundaries

SEA Overlay - Notified Version

Proposed revised SEA boundary

SEA area recommended for exclusion





Date: October 2013

Changes to SEA Overlay

A4 @ 1:7,107

Proposed revised SEA boundary

SEA area recommended for exclusion





Date: October 2013

SEA\_T\_2661a

Changes to SEA Overlay

A4 @ 1:1,588

SEA Overlay - Notified Version

Proposed revised SEA boundary

SEA area recommended for exclusion





Date: October 2013

SEA\_T\_2664

Changes to SEA Overlay

A4 @ 1:1,055

Parcel Boundaries

SEA Overlay - Notified Version

Proposed revised SEA boundary

SEA area recommended for exclusion





Date: October 2013

SEA\_T\_2666

Changes to SEA Overlay

A4 @ 1:1,545

Parcel Boundaries

SEA Overlay - Notified Version

Proposed revised SEA boundary

SEA area recommended for exclusion





Date: October 2013

SEA\_T\_2666a

Changes to SEA Overlay

A4 @ 1:874

Parcel Boundaries

SEA Overlay - Notified Version

Proposed revised SEA boundary

SEA area recommended for exclusion





Date: October 2013

SEA\_T\_2667

Changes to SEA Overlay

A4 @ 1:732

Parcel Boundaries

SEA Overlay - Notified Version

Proposed revised SEA boundary

SEA area recommended for exclusion





Date: October 2013

SEA\_T\_2669

Changes to SEA Overlay

A4 @ 1:2,622

Parcel Boundaries

SEA Overlay - Notified Version

Proposed revised SEA boundary

SEA area recommended for exclusion





Date: October 2013

SEA\_T\_2680

Changes to SEA Overlay

A4 @ 1:858

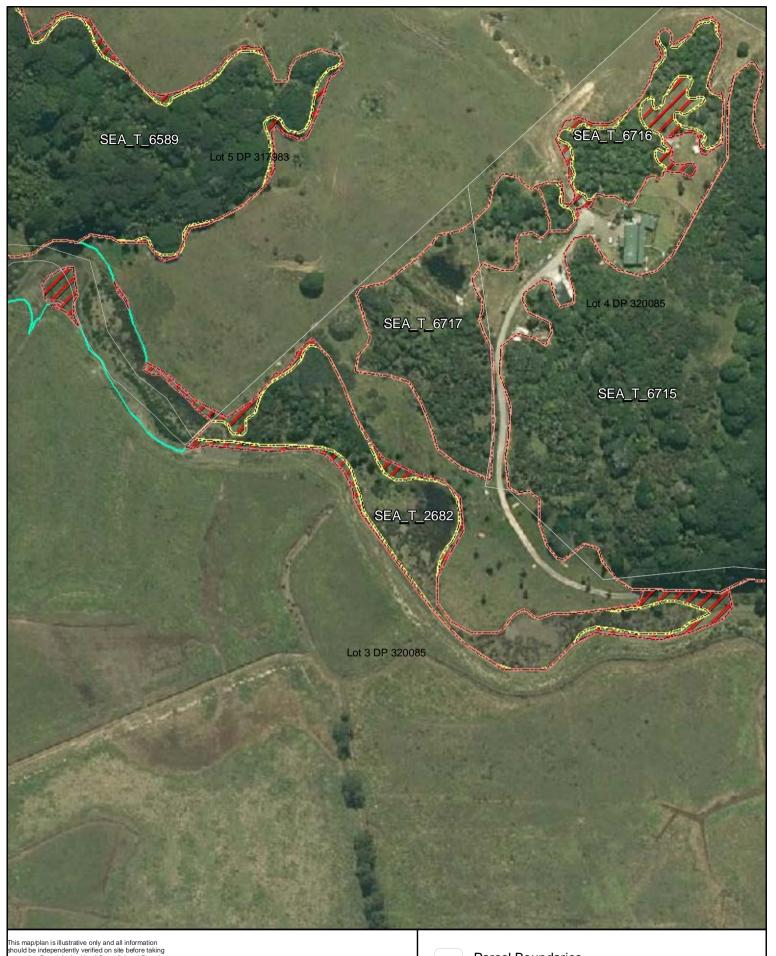
**Parcel Boundaries** 

SEA Overlay - Notified Version

Proposed revised SEA boundary

SEA area recommended for exclusion





Date: October 2013

SEA\_T\_2682

Changes to SEA Overlay

A4 @ 1:1,835

Parcel Boundaries

SEA Overlay - Notified Version

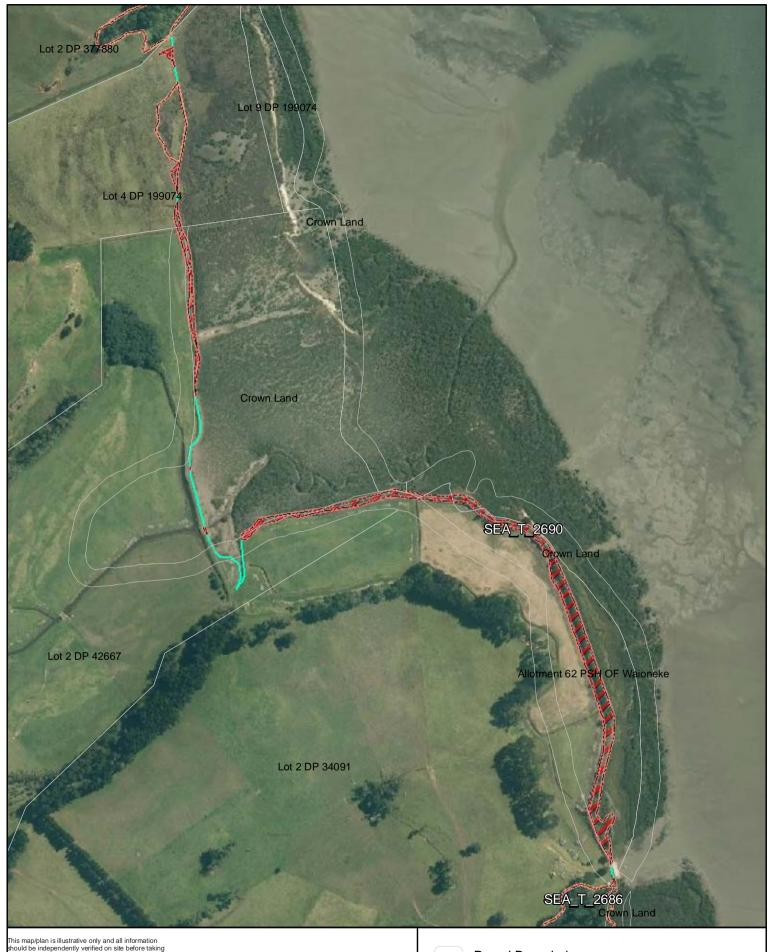
Proposed revised SEA boundary

SEA area recommended for exclusion





Date: October 2013 A4 @ 1:30,228



Date: October 2013

SEA\_T\_2690

Changes to SEA Overlay

A4 @ 1:4,778

Parcel Boundaries

SEA Overlay - Notified Version

Proposed revised SEA boundary

SEA area recommended for exclusion





Date: October 2013

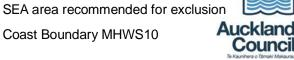
SEA\_T\_2692

Changes to SEA Overlay

A4 @ 1:1,415

SEA Overlay - Notified Version

Proposed revised SEA boundary





Date: October 2013

SEA\_T\_2696

Changes to SEA Overlay

A4 @ 1:772

Parcel Boundaries

SEA Overlay - Notified Version

Proposed revised SEA boundary

SEA area recommended for exclusion





Date: October 2013

SEA\_T\_2698

Changes to SEA Overlay

A4 @ 1:2,298

Parcel Boundaries

SEA Overlay - Notified Version

Proposed revised SEA boundary

SEA area recommended for exclusion





Date: October 2013

SEA\_T\_2722

Changes to SEA Overlay

A4 @ 1:180

Parcel Boundaries

SEA Overlay - Notified Version

Proposed revised SEA boundary

SEA area recommended for exclusion





Date: October 2013

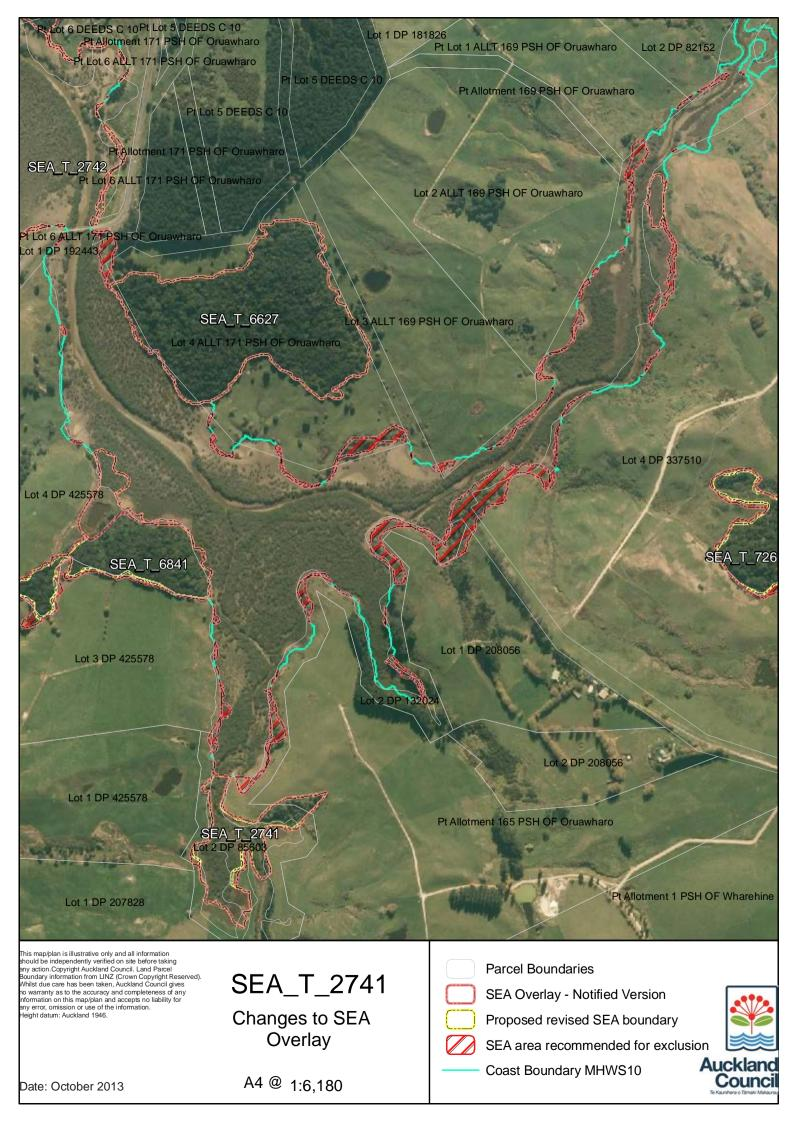
Changes to SEA Overlay

A4 @ 1:9,739

Proposed revised SEA boundary

SEA area recommended for exclusion









SEA\_T\_2752

Changes to SEA Overlay

A4 @ 1:444

Parcel Boundaries

SEA Overlay - Notified Version

Proposed revised SEA boundary

SEA area recommended for exclusion

Coast Boundary MHWS10



Date: October 2013



Date: October 2013

SEA\_T\_2760

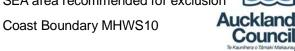
Changes to SEA Overlay

A4 @ 1:1,270

SEA Overlay - Notified Version

Proposed revised SEA boundary

SEA area recommended for exclusion





Date: October 2013

SEA\_T\_2772

Changes to SEA Overlay

A4 @ 1:855

Parcel Boundaries

SEA Overlay - Notified Version

Proposed revised SEA boundary

SEA area recommended for exclusion

