

Date: October 2013

Changes to SEA Overlay

A4 @ 1:4,657

Proposed revised SEA boundary

SEA area recommended for exclusion





Date: October 2013

SEA_T_6984 Changes to SEA Overlay

A4 @ 1:264

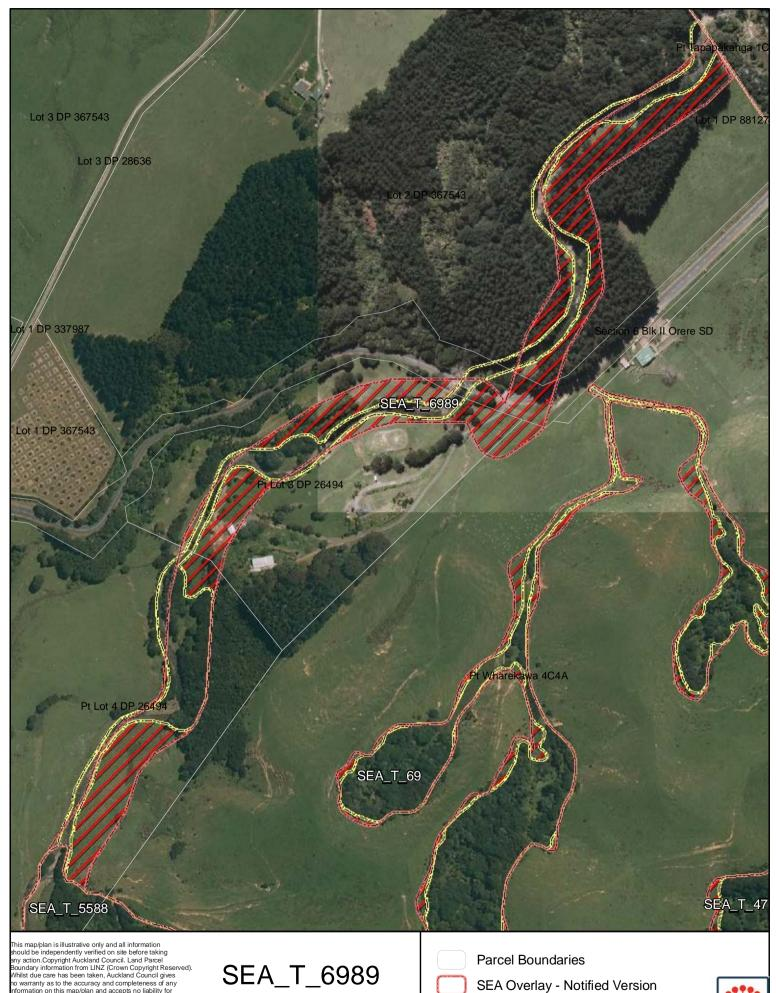
Parcel Boundaries

SEA Overlay - Notified Version

Proposed revised SEA boundary

SEA area recommended for exclusion





Date: October 2013

Changes to SEA Overlay

A4 @ 1:3,475

Proposed revised SEA boundary

SEA area recommended for exclusion





Date: October 2013

SEA_T_6995
Changes to SEA Overlay

A4 @ 1:2,067

Parcel Boundaries

SEA Overlay - Notified Version

Proposed revised SEA boundary

SEA area recommended for exclusion





Changes to SEA Overlay

A4 @ 1:1,041

Date: October 2013


Proposed revised SEA boundary

SEA area recommended for exclusion





Date: October 2013 A4 @ 1:1,864




Proposed revised SEA boundary SEA area recommended for exclusion Aucklan

Counci

Coast Boundary MHWS10

Date: October 2013



Date: October 2013

SEA_T_7007 Changes to SEA Overlay

SEA Overlay - Notified Version Proposed revised SEA boundary SEA area recommended for exclusion Coast Boundary MHWS10

Aucklan

Counci

A4 @ 1:6,240



Changes to SEA Overlay

SEA Overlay - Notified Version Proposed revised SEA boundary SEA area recommended for exclusion Aucklan Coast Boundary MHWS10


Counci



Coast Boundary MHWS10

A4 @ 1:1,930

Date: October 2013



Counc

A4 @ 1:6,284

Date: October 2013



Date: October 2013

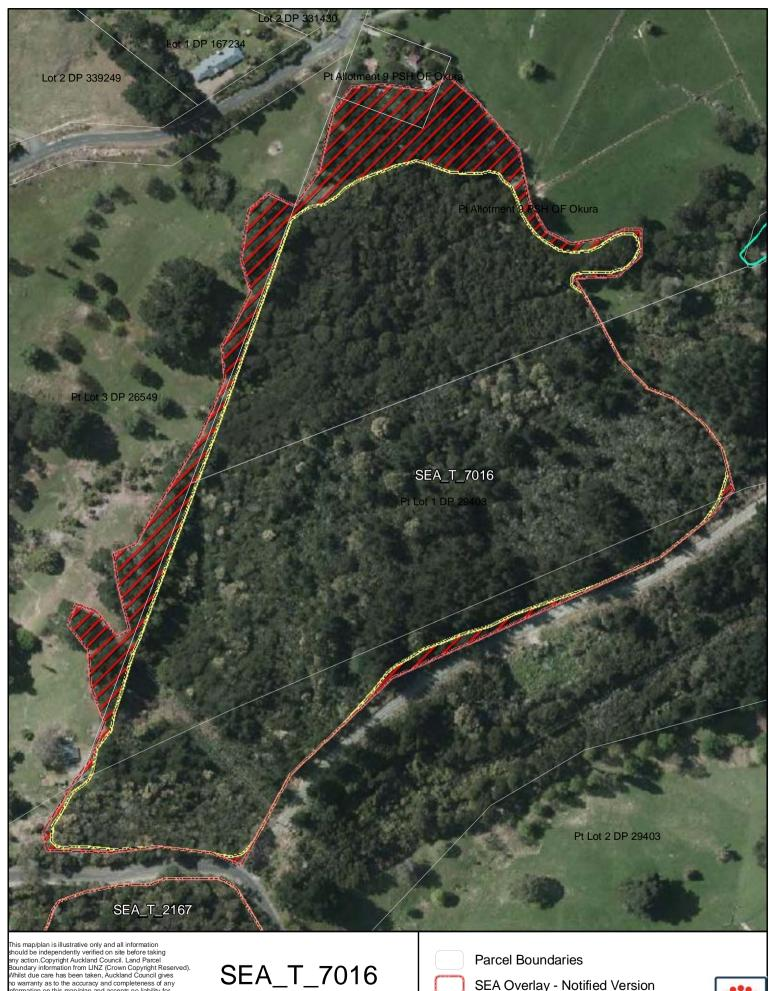
Changes to SEA Overlay

A4 @ 1:2,045

Proposed revised SEA boundary

SEA area recommended for exclusion





Date: October 2013

Changes to SEA Overlay

A4 @ 1:2,054

SEA Overlay - Notified Version

Proposed revised SEA boundary

SEA area recommended for exclusion





Date: October 2013

SEA_T_7018
Changes to SEA Overlay

A4 @ 1:1,459

SEA Overlay - Notified Version

Proposed revised SEA boundary

SEA area recommended for exclusion





Date: October 2013

SEA_T_7021
Changes to SEA Overlay

A4 @ 1:1,428

Parcel Boundaries

SEA Overlay - Notified Version

Proposed revised SEA boundary

SEA area recommended for exclusion





Date: October 2013

SEA_T_7024
Changes to SEA Overlay

A4 @ 1:474

Parcel Boundaries

SEA Overlay - Notified Version

Proposed revised SEA boundary

SEA area recommended for exclusion



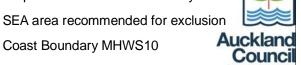


Date: October 2013

Changes to SEA Overlay

A4 @ 1:4,991

Proposed revised SEA boundary





Date: October 2013

SEA_T_7037 Changes to SEA Overlay

A4 @ 1:1,672

Parcel Boundaries

SEA Overlay - Notified Version

Proposed revised SEA boundary

SEA area recommended for exclusion





Date: October 2013

SEA_T_7038
Changes to SEA Overlay

A4 @ 1:2,567

Parcel Boundaries

SEA Overlay - Notified Version

Proposed revised SEA boundary

SEA area recommended for exclusion





Changes to SEA Overlay

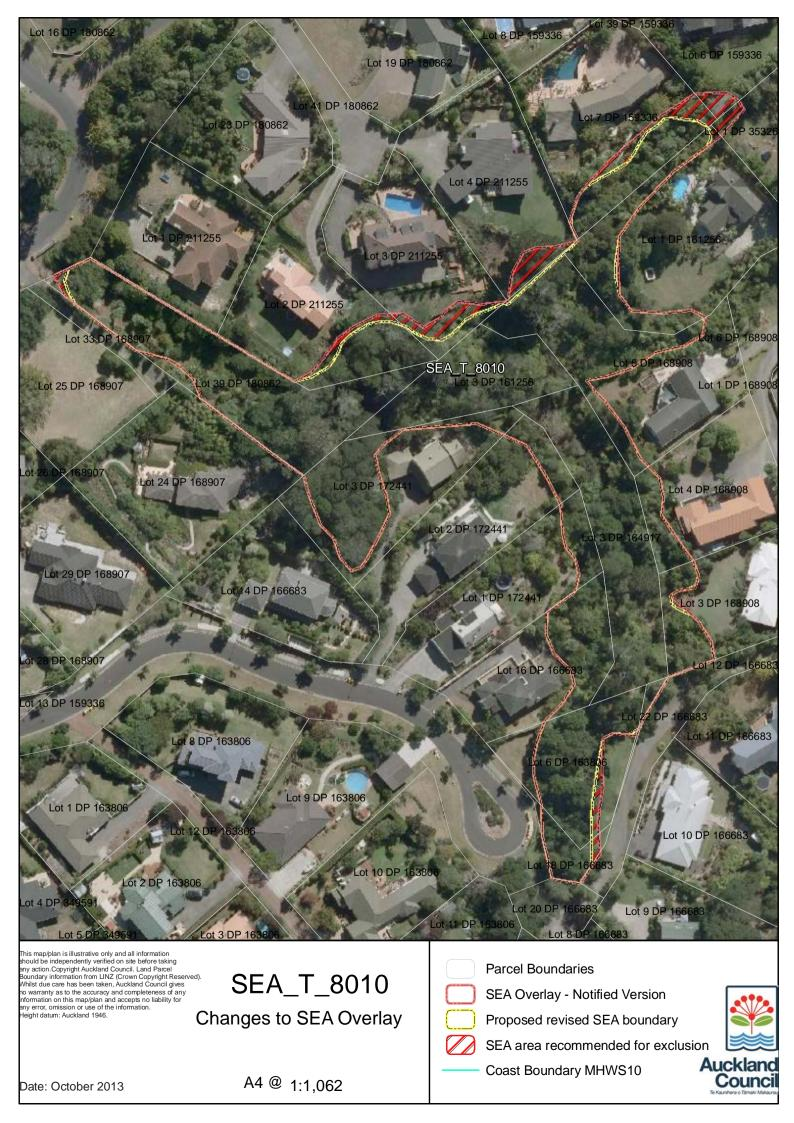
A4 @ 1:516

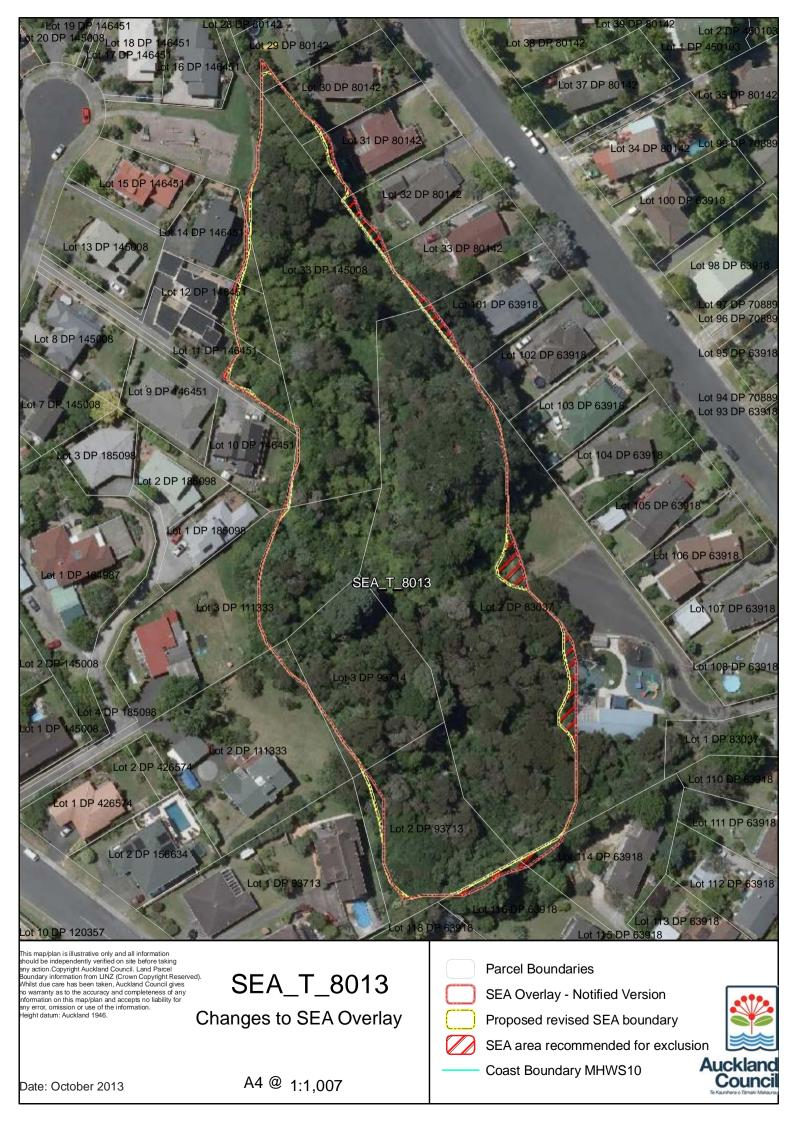
Date: October 2013

Proposed revised SEA boundary


SEA area recommended for exclusion













Date: October 2013

SEA_T_8022 Changes to SEA Overlay

A4 @ 1:744


Parcel Boundaries

SEA Overlay - Notified Version

Proposed revised SEA boundary

SEA area recommended for exclusion





A4 @ 1:432

Date: October 2013



Date: October 2013

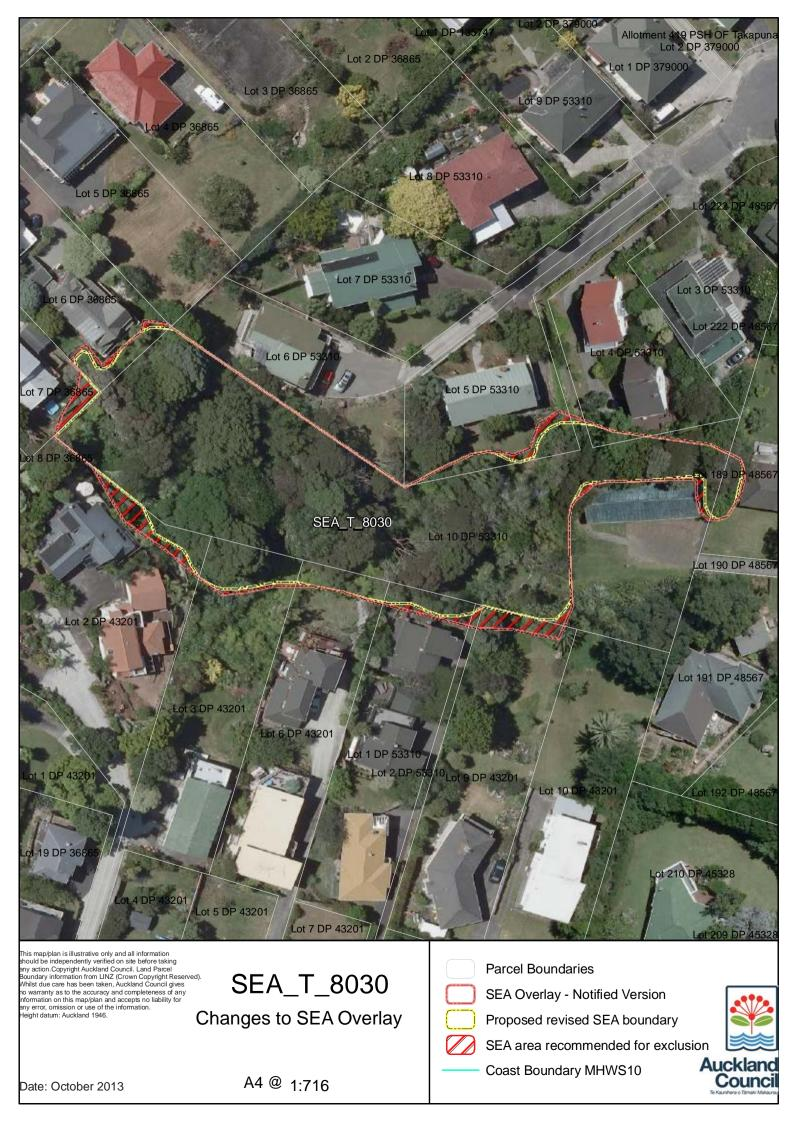
SEA_T_8027
Changes to SEA Overlay

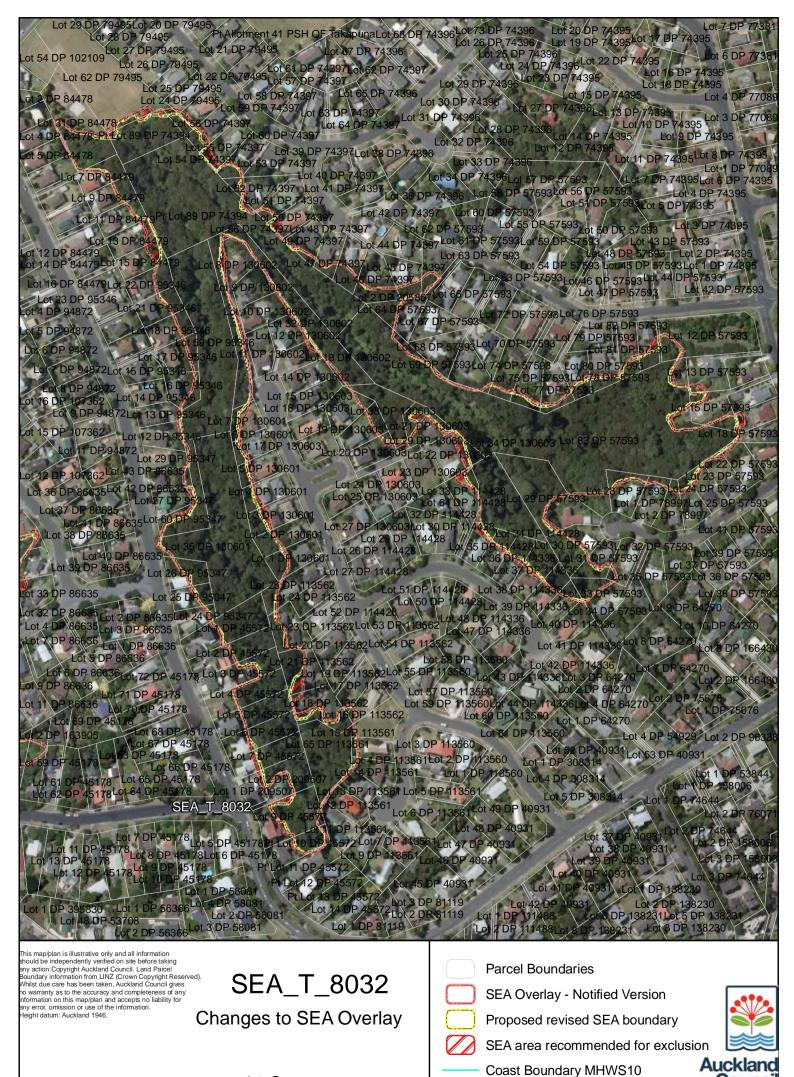
SEA Overlay - No

SEA Overlay - Notified Version

Proposed revised SEA boundary

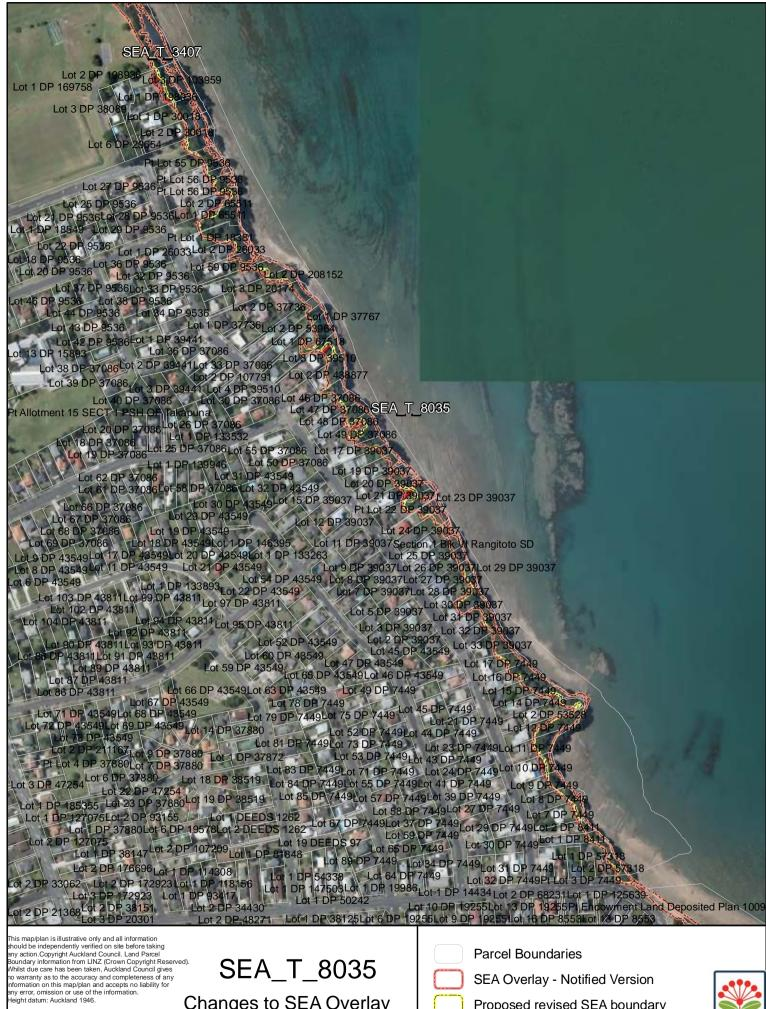
SEA area recommended for exclusion





A4 @ 1:3,196

Date: October 2013



Date: October 2013

Changes to SEA Overlay

Proposed revised SEA boundary SEA area recommended for exclusion Aucklan Coast Boundary MHWS10

Counci



Date: October 2013

SEA_T_8038 Changes to SEA Overlay

A4 @ 1:921

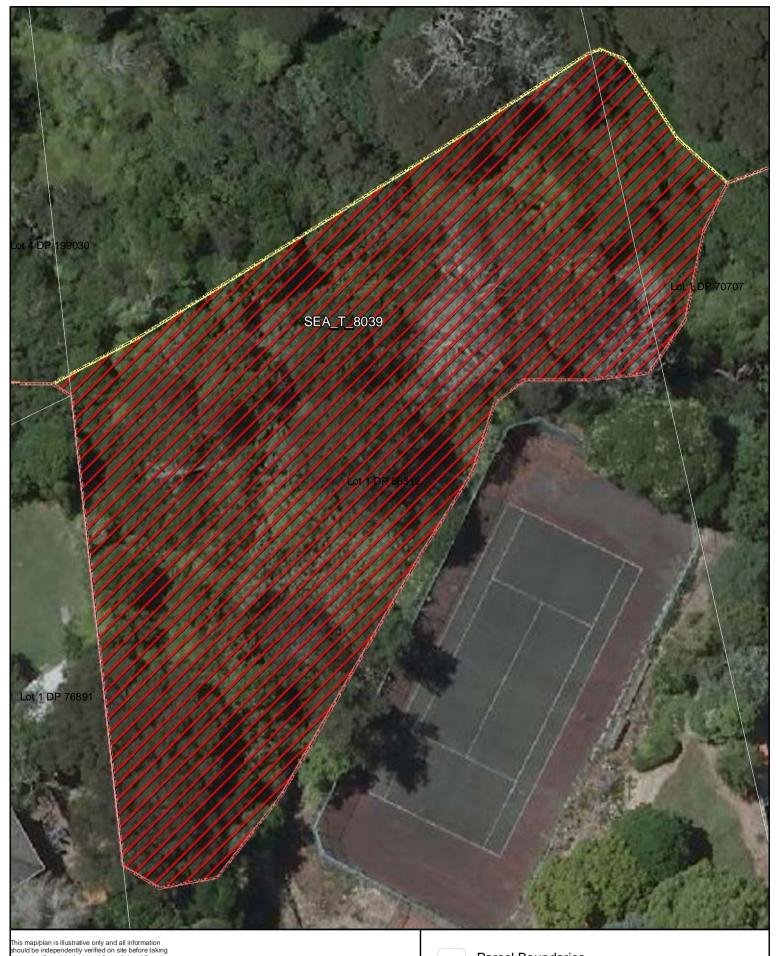
Parcel Boundaries

SEA Overlay - Notified Version

Proposed revised SEA boundary

SEA area recommended for exclusion





Date: October 2013

SEA_T_8039 Changes to SEA Overlay


A4 @ 1:279

Parcel Boundaries

SEA Overlay - Notified Version

Proposed revised SEA boundary

SEA area recommended for exclusion Auckland Council




Date: October 2013

Changes to SEA Overlay

Proposed revised SEA boundary

SEA area recommended for exclusion



SEA_T_8042 Changes to SEA Overlay SEA Overlay - Notified Version

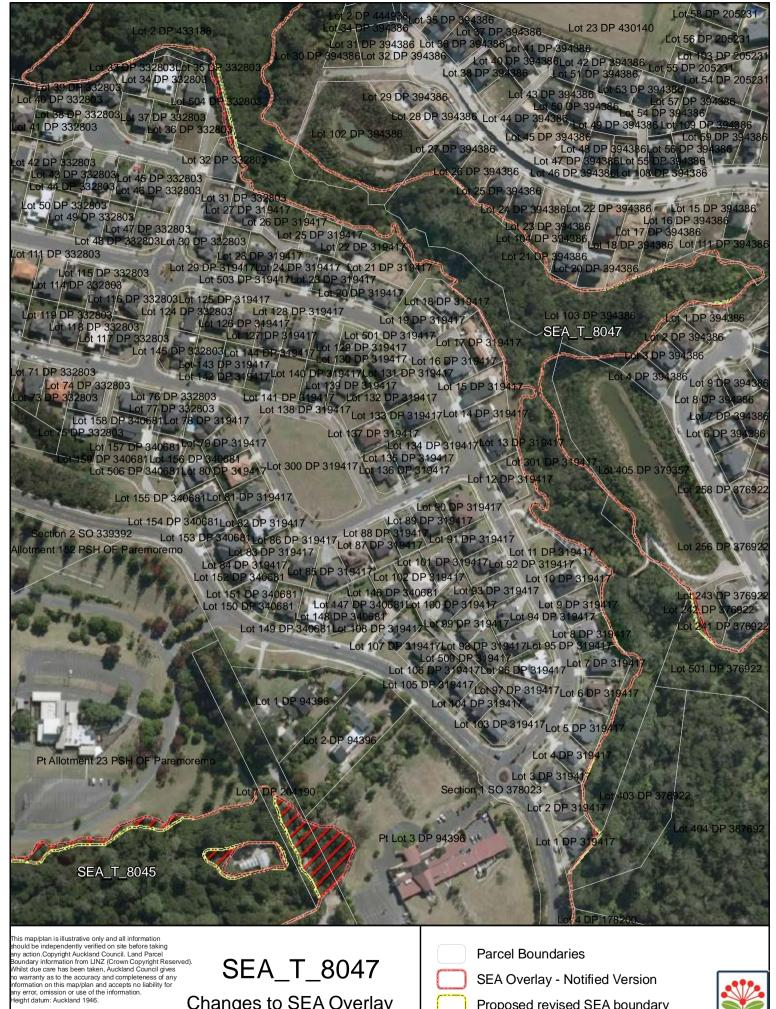
Proposed revised SEA boundary

SEA area recommended for exclusion

Aucklan

Counci





Date: October 2013

Changes to SEA Overlay

Proposed revised SEA boundary SEA area recommended for exclusion





Date: October 2013

SEA_T_8053 Changes to SEA Overlay

A4 @ 1:314

SEA Overlay - Notified Version

Proposed revised SEA boundary

SEA area recommended for exclusion





Date: October 2013

SEA_T_8058 Changes to SEA Overlay

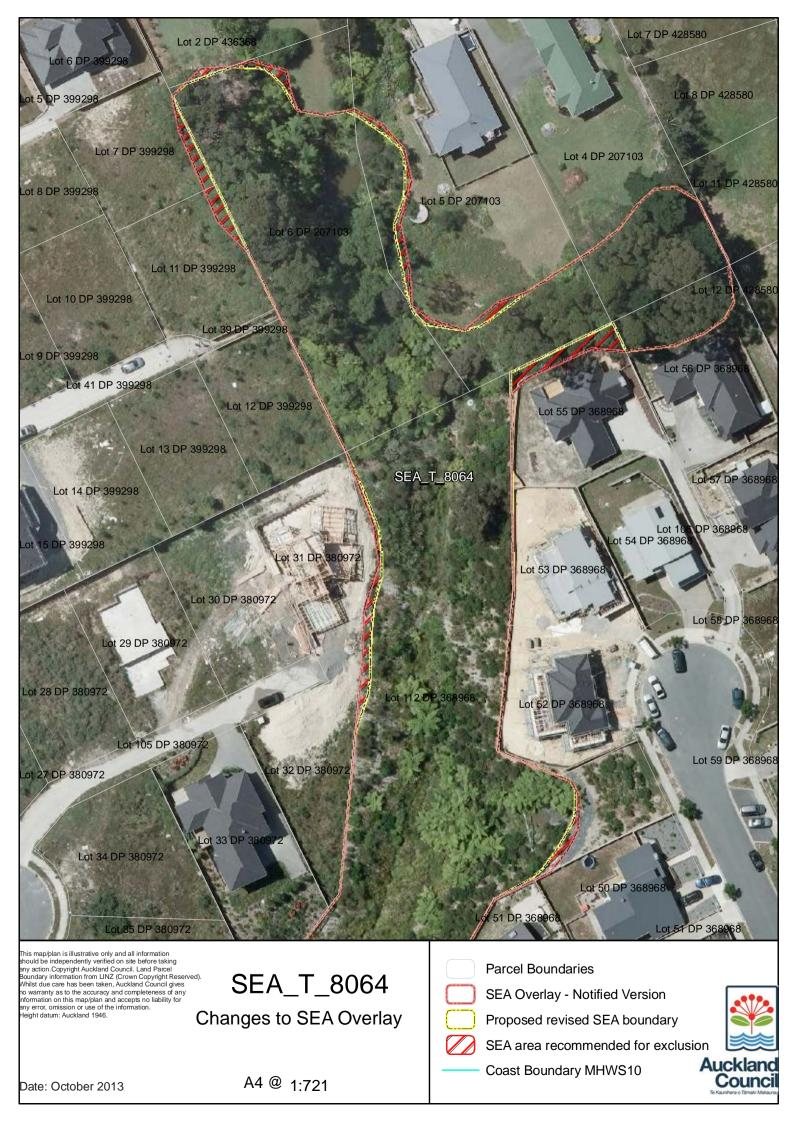
A4 @ 1:379

SEA Overlay - Notified Version

Proposed revised SEA boundary

SEA area recommended for exclusion



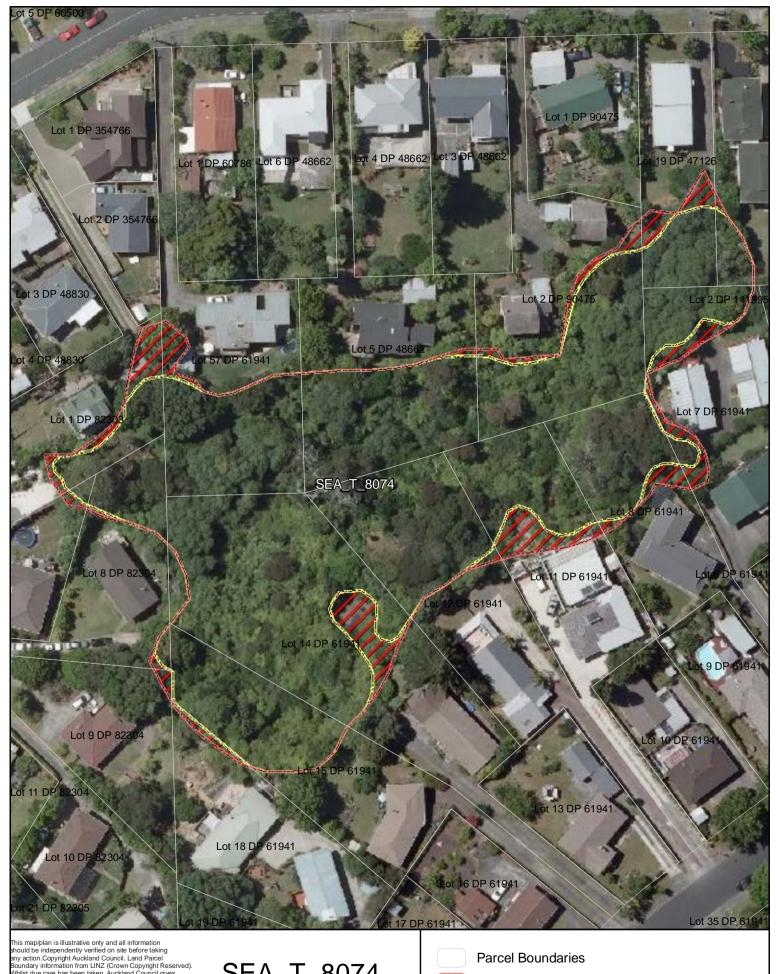




A4 @ 1:3,543

Date: October 2013





Date: October 2013

SEA_T_8074 Changes to SEA Overlay

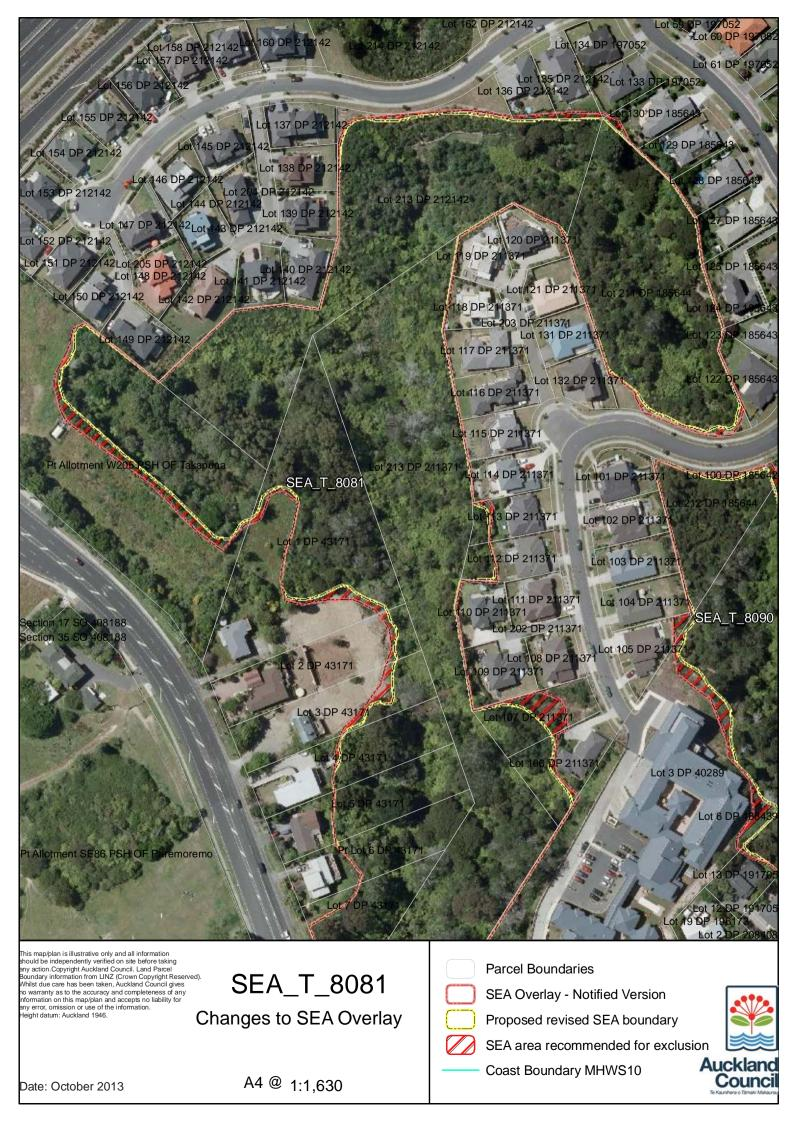
A4 @ 1:790

SEA Overlay - Notified Version

Proposed revised SEA boundary

SEA area recommended for exclusion







Date: October 2013

Changes to SEA Overlay

Proposed revised SEA boundary SEA area recommended for exclusion Coast Boundary MHWS10

A4 @ 1:3,937



Date: October 2013

SEA_T_8084 Changes to SEA Overlay

A4 @ 1:780

SEA Overlay - Notified Version

Proposed revised SEA boundary

SEA area recommended for exclusion

