

Date: October 2013

SEA_T_8253
Changes to SEA Overlay

A4 @ 1:244

Parcel Boundaries

SEA Overlay - Notified Version

_ _ . .

Proposed revised SEA boundary

SEA area recommended for exclusion





Date: October 2013

SEA_T_8254 Changes to SEA Overlay

A4 @ 1:1,104

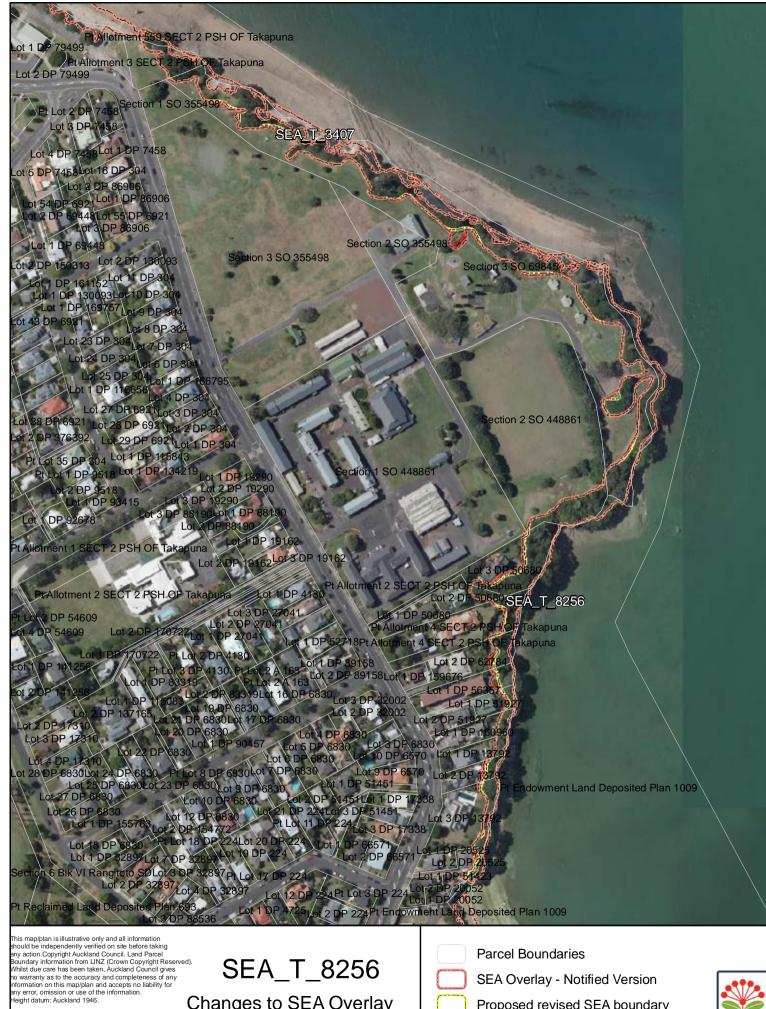
Parcel Boundaries

SEA Overlay - Notified Version

Proposed revised SEA boundary

SEA area recommended for exclusion



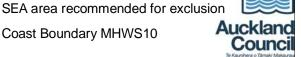


A4 @ 1:3,173

Date: October 2013

Changes to SEA Overlay

Proposed revised SEA boundary





Date: October 2013

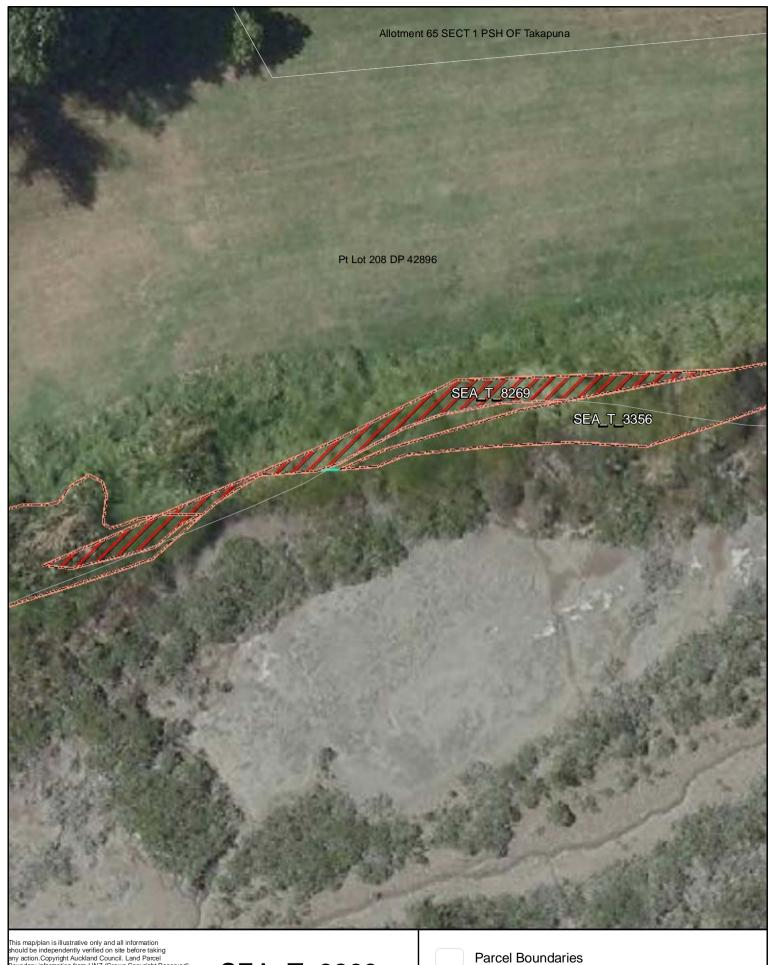
SEA_T_8259 Changes to SEA Overlay

SEA Overlay - Notified Version

Proposed revised SEA boundary

SEA area recommended for exclusion

Coast Boundary MHWS10



Date: October 2013

SEA_T_8269
Changes to SEA Overlay

SEA Overlay - Notified Version

Proposed revised SEA boundary

SEA area recommended for exclusion

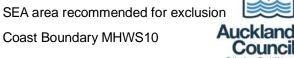
Coast Boundary MHWS10



SEA_T_8278 Changes to SEA Overlay

SEA Overlay - Notified Version

Proposed revised SEA boundary



Date: October 2013



Date: October 2013

SEA_T_8284
Changes to SEA Overlay

A4 @ 1:127

SEA Overlay - Notified Version

Proposed revised SEA boundary

SEA area recommended for exclusion





Date: October 2013

SEA_T_8289 Changes to SEA Overlay

Parcel Boundaries

SEA Overlay - Notified Version

Proposed revised SEA boundary

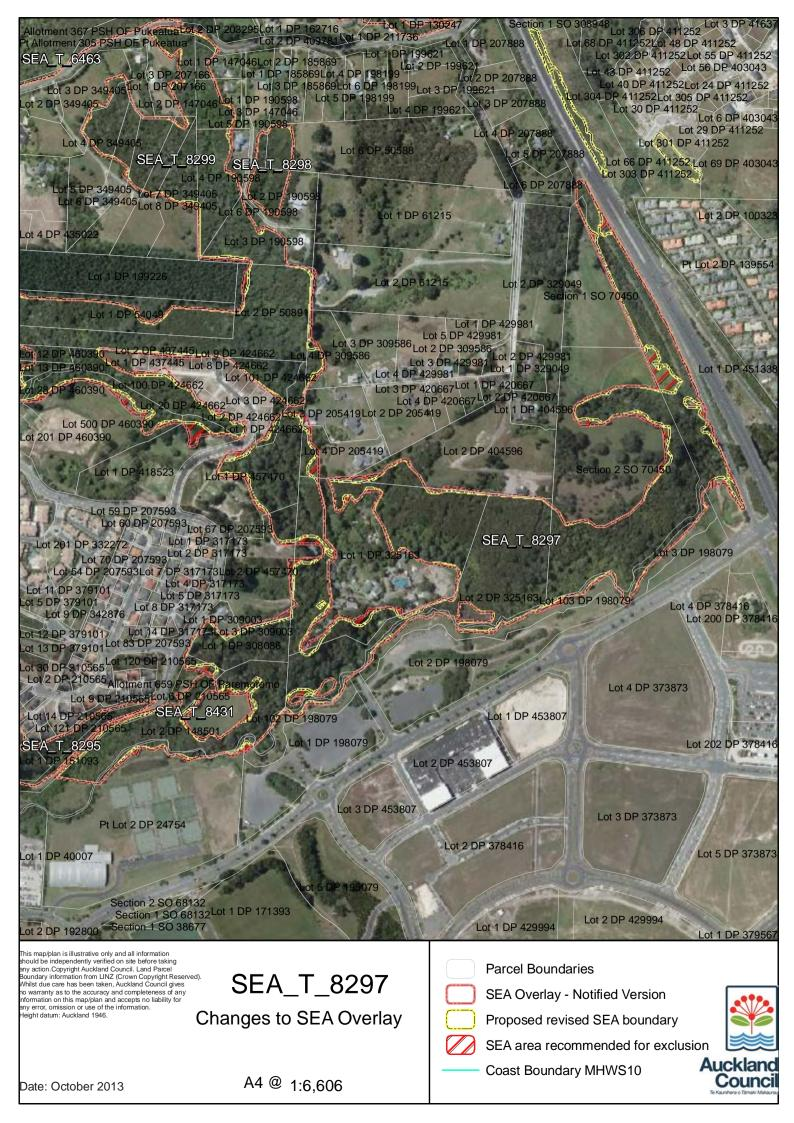




SEA area recommended for exclusion









Date: October 2013

SEA_T_8298 Changes to SEA Overlay

A4 @ 1:708

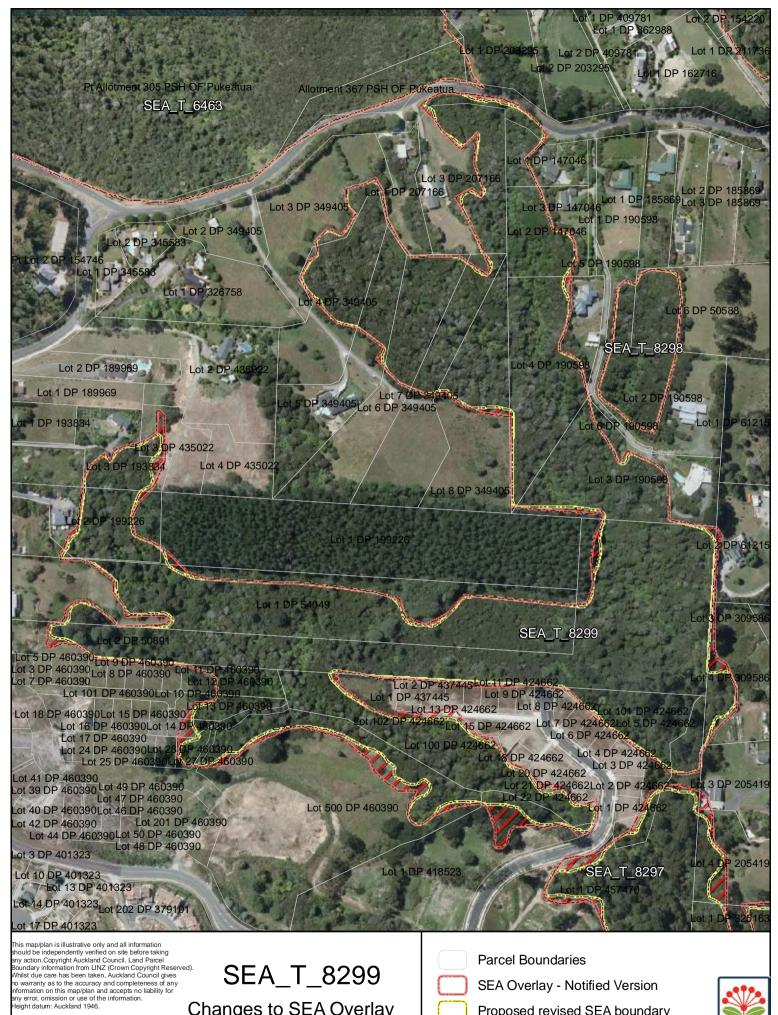
Parcel Boundaries

SEA Overlay - Notified Version

Proposed revised SEA boundary

SEA area recommended for exclusion





Changes to SEA Overlay

Proposed revised SEA boundary SEA area recommended for exclusion Coast Boundary MHWS10

A4 @ 1:3,672

Date: October 2013





Date: October 2013

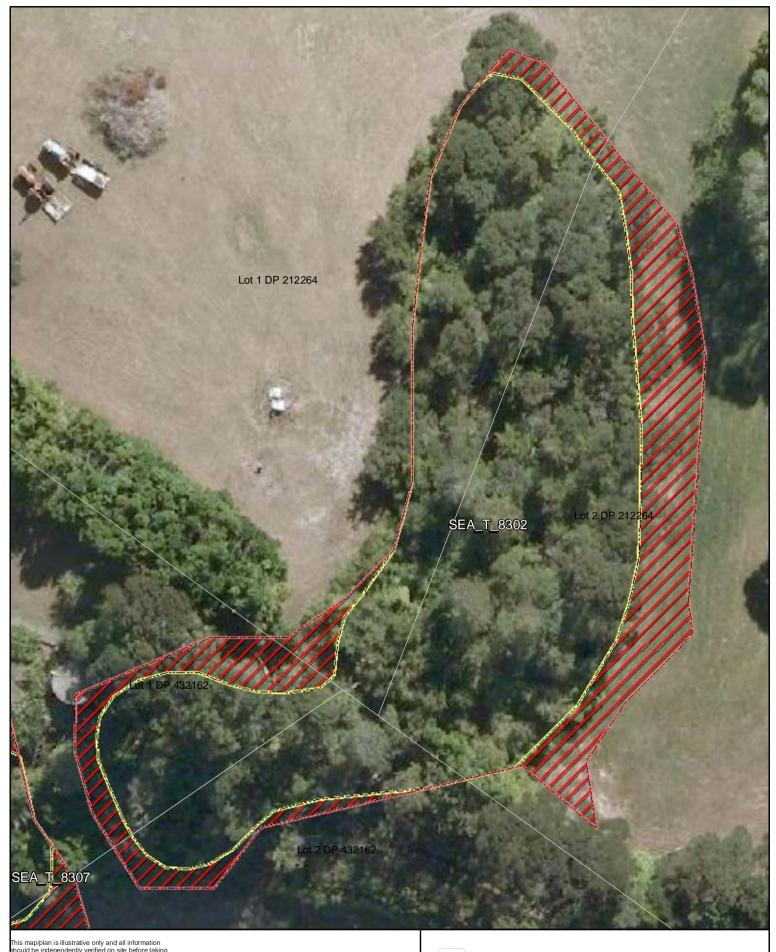
Changes to SEA Overlay

A4 @ 1:1,417

Proposed revised SEA boundary

SEA area recommended for exclusion





Date: October 2013

SEA_T_8302 Changes to SEA Overlay

Parcel Boundaries

SEA Overlay - Notified Version

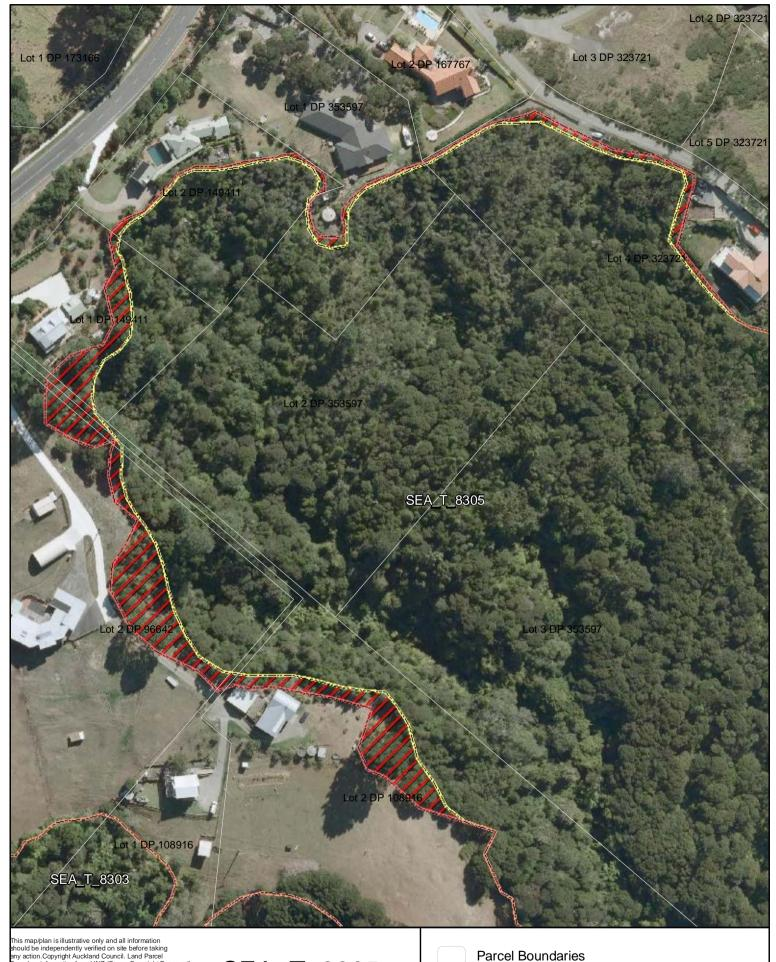
Proposed revised SEA boundary



SEA area recommended for exclusion







Date: October 2013

SEA_T_8305 Changes to SEA Overlay

A4 @ 1:1,450

SEA Overlay - Notified Version

Proposed revised SEA boundary

SEA area recommended for exclusion





Date: October 2013

SEA_T_8307 Changes to SEA Overlay

A4 @ 1:446

SEA Overlay - Notified Version

Proposed revised SEA boundary

SEA area recommended for exclusion





Date: October 2013

SEA_T_8308 Changes to SEA Overlay

SEA Overlay - Notified Version

Proposed revised SEA boundary

SEA area recommended for exclusion

Coast Boundary MHWS10



Date: October 2013

SEA_T_8310
Changes to SEA Overlay

A4 @ 1:301

Parcel Boundaries

SEA Overlay - Notified Version

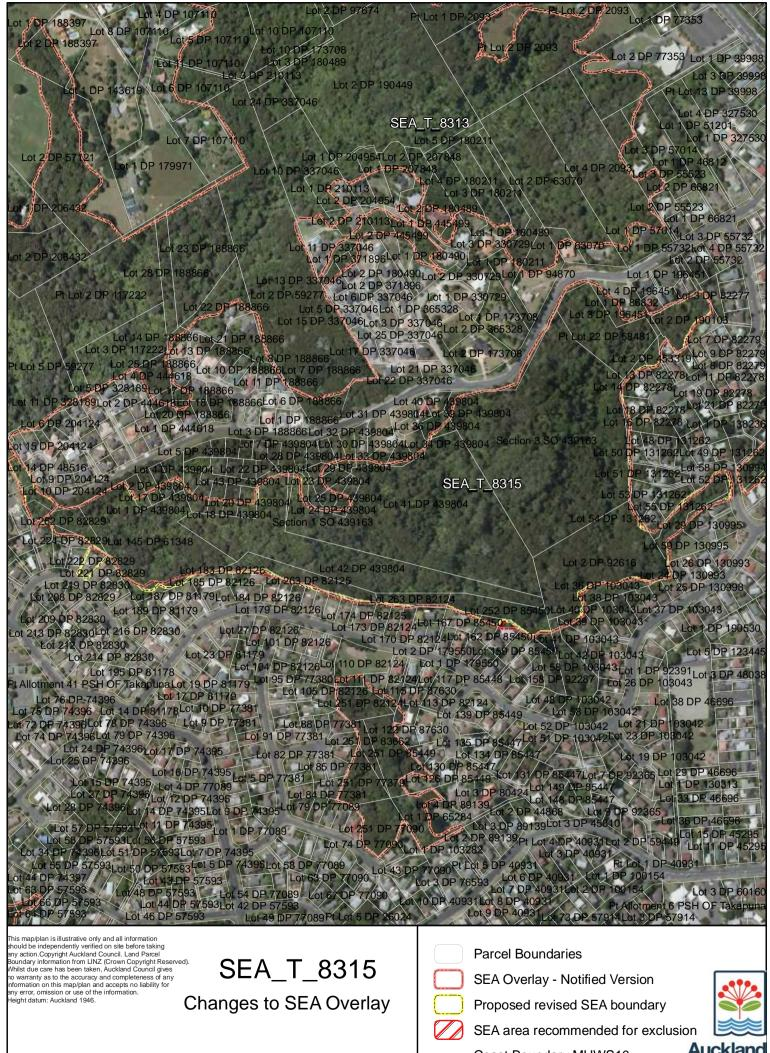
Proposed revised SEA boundary

SEA area recommended for exclusion






A4 @ 1:330 Date: October 2013



A4 @ 1:5,203

Date: October 2013





Date: October 2013

Changes to SEA Overlay

Proposed revised SEA boundary SEA area recommended for exclusion Coast Boundary MHWS10

A4 @ 1:2,802



A4 @ 1:2.600

Date: October 2013





Date: October 2013

SEA_T_8322 Changes to SEA Overlay

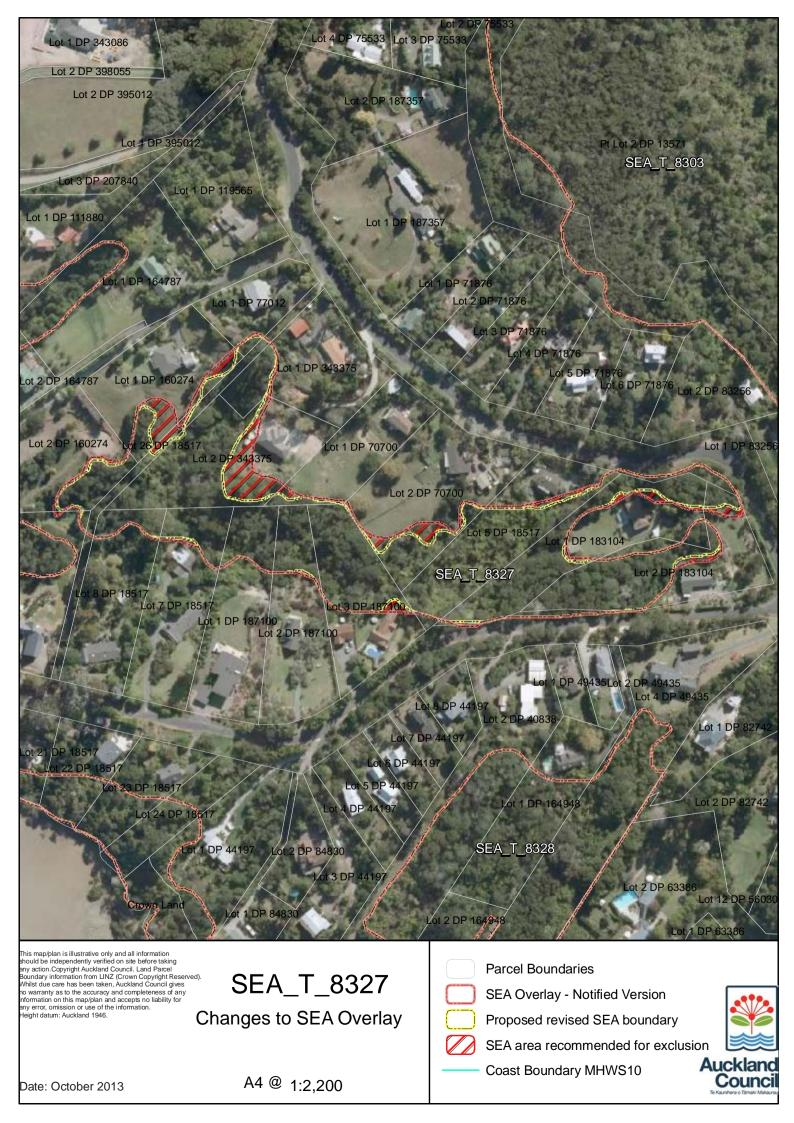
A4 @ 1:962

SEA Overlay - Notified Version

Proposed revised SEA boundary

SEA area recommended for exclusion







Date: October 2013

SEA_T_8330
Changes to SEA Overlay

A4 @ 1:2,535

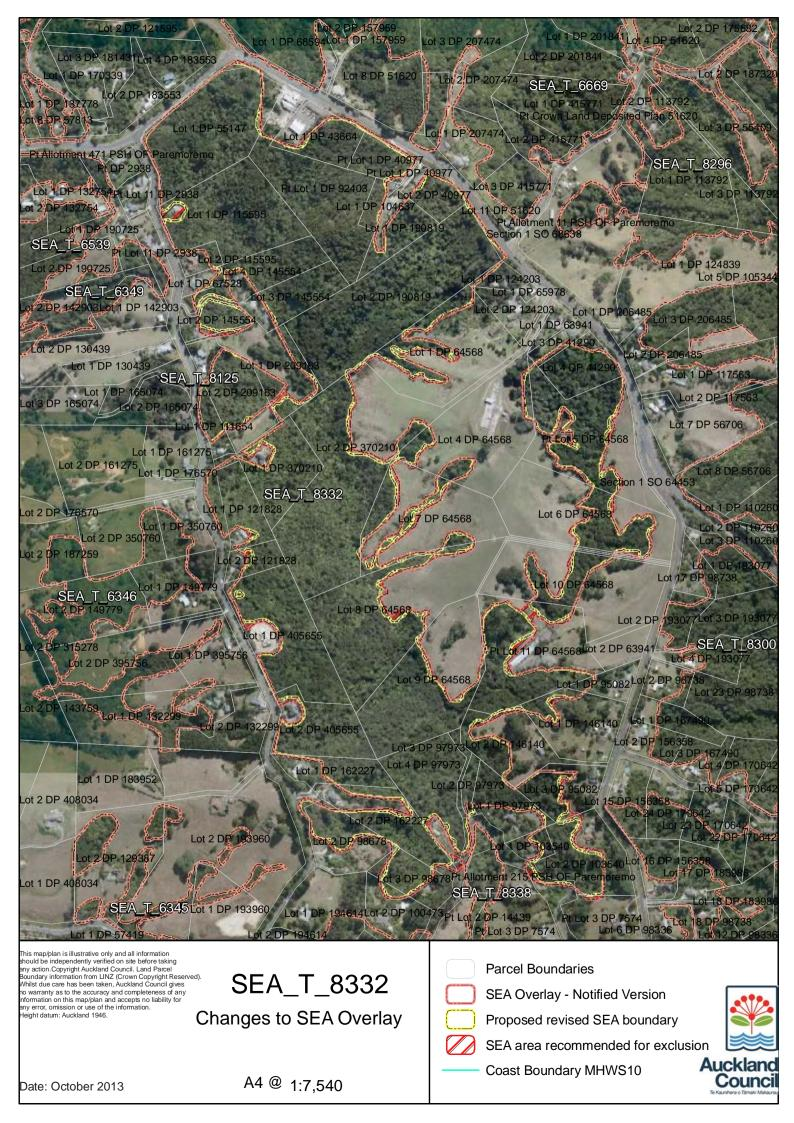
Parcel Boundaries

SEA Overlay - Notified Version

Proposed revised SEA boundary

SEA area recommended for exclusion







Date: October 2013

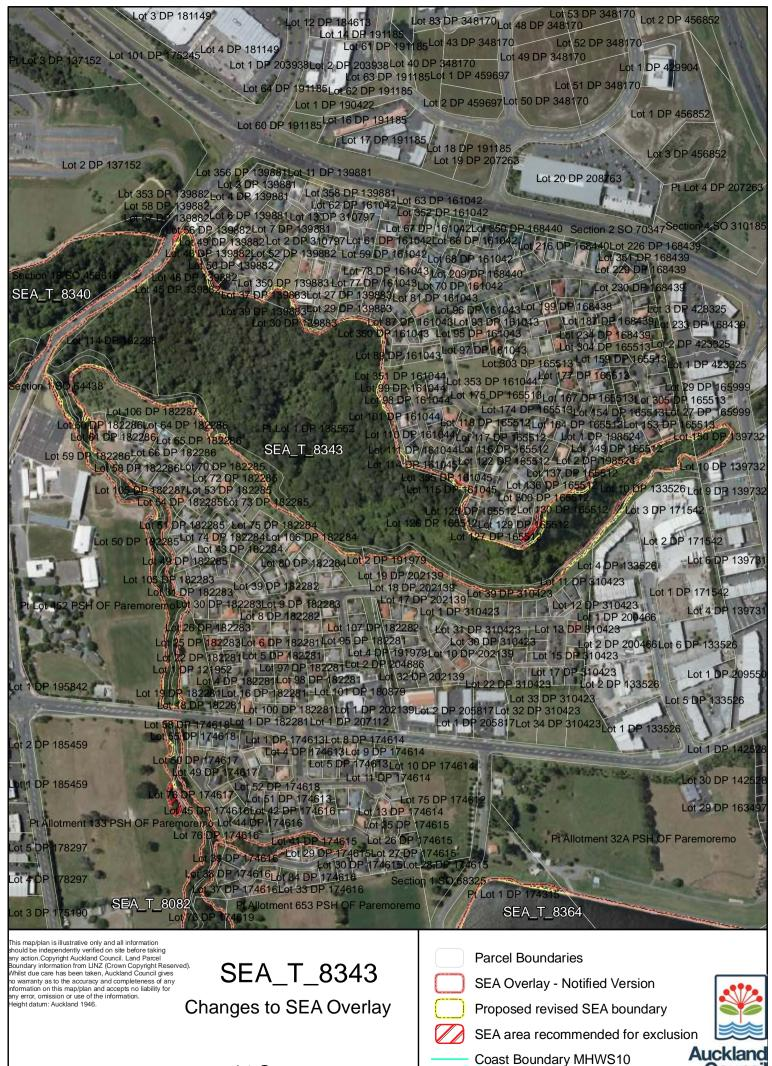
Changes to SEA Overlay

A4 @ 1:1,759

Proposed revised SEA boundary

SEA area recommended for exclusion





A4 @ 1:5,653

Date: October 2013



Date: October 2013

SEA_T_8353 Changes to SEA Overlay

A4 @ 1:649

Parcel Boundaries

SEA Overlay - Notified Version

Proposed revised SEA boundary

SEA area recommended for exclusion





Changes to SEA Overlay

A4 @ 1:1,717

Date: October 2013

Proposed revised SEA boundary

SEA area recommended for exclusion





Date: October 2013

SEA_T_8357 Changes to SEA Overlay

A4 @ 1:825

Parcel Boundaries

SEA Overlay - Notified Version

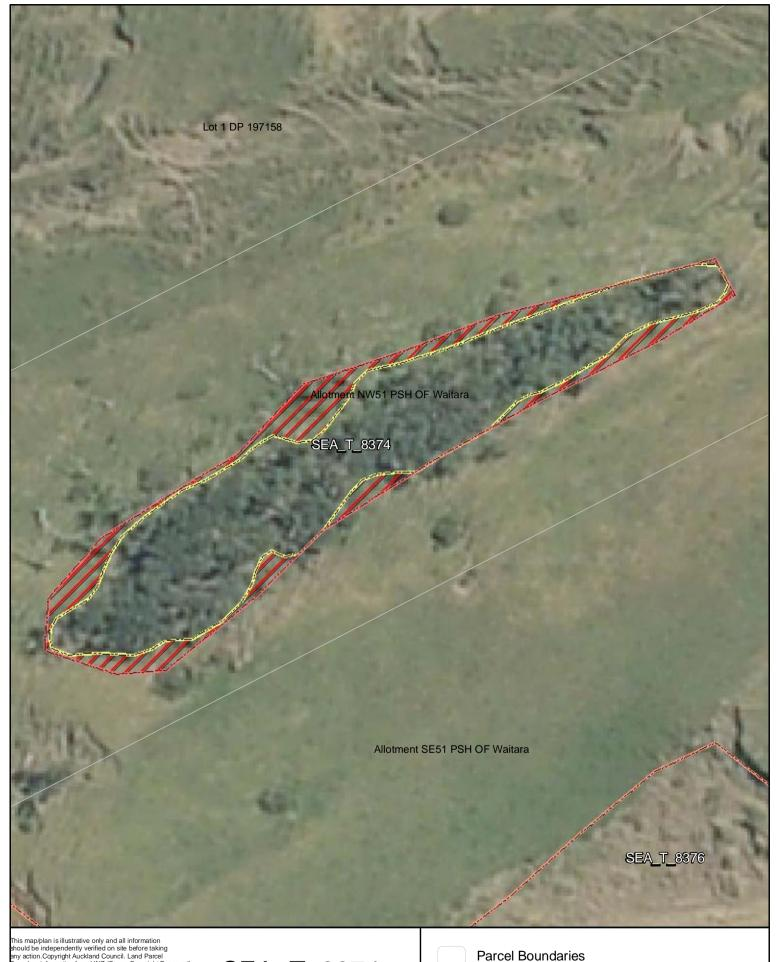
Proposed revised SEA boundary

SEA area recommended for exclusion









Date: October 2013

SEA_T_8374
Changes to SEA Overlay

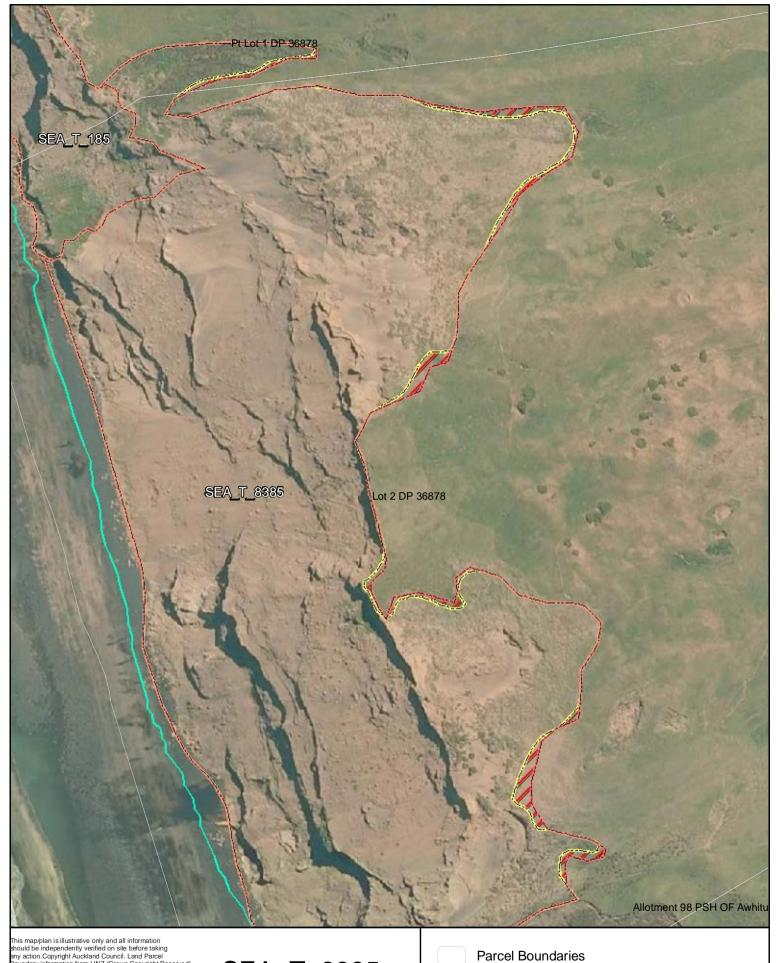
SEA Overlag

SEA Overlay - Notified Version

Proposed revised SEA boundary

SEA area recommended for exclusion

Coast Boundary MHWS10



Date: October 2013

SEA_T_8385 Changes to SEA Overlay

A4 @ 1:2,453

SEA Overlay - Notified Version

Proposed revised SEA boundary

SEA area recommended for exclusion





A4 @ 1:3,528

Date: October 2013

SEA area recommended for exclusion





Date: October 2013

SEA_T_8392 Changes to SEA Overlay

A4 @ 1:11,059

SEA Overlay - Notified Version

Proposed revised SEA boundary

SEA area recommended for exclusion





Date: October 2013

SEA_T_8397
Changes to SEA Overlay

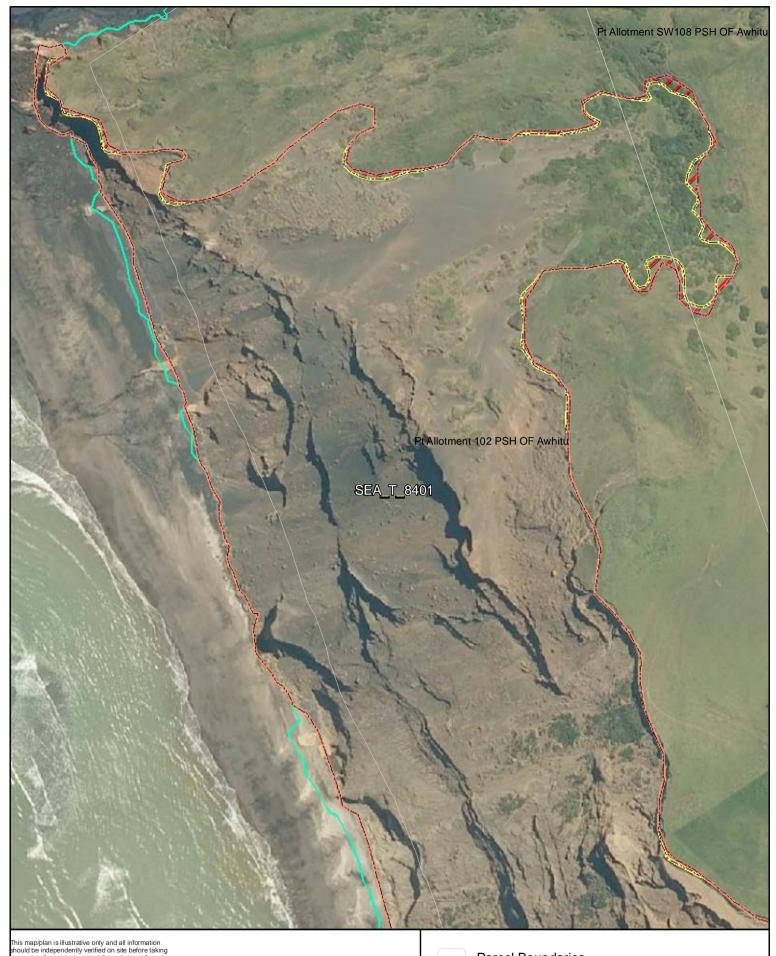
Parcel Boundaries

SEA Overlay - Notified Version

Proposed revised SEA boundary

SEA area recommended for exclusion

Coast Boundary MHWS10



Date: October 2013

SEA_T_8401 Changes to SEA Overlay

A4 @ 1:2,428

Parcel Boundaries

SEA Overlay - Notified Version

Proposed revised SEA boundary

SEA area recommended for exclusion







Changes to SEA Overlay

A4 @ 1:172

Proposed revised SEA boundary

SEA area recommended for exclusion





Date: October 2013

SEA_T_8428 Changes to SEA Overlay

A4 @ 1:2,063

SEA Overlay - Notified Version

Proposed revised SEA boundary

SEA area recommended for exclusion





Date: October 2013

SEA_T_8431 Changes to SEA Overlay


A4 @ 1:281

SEA Overlay - Notified Version

Proposed revised SEA boundary

SEA area recommended for exclusion





Date: October 2013

SEA_T_8437 Changes to SEA Overlay

A4 @ 1:515

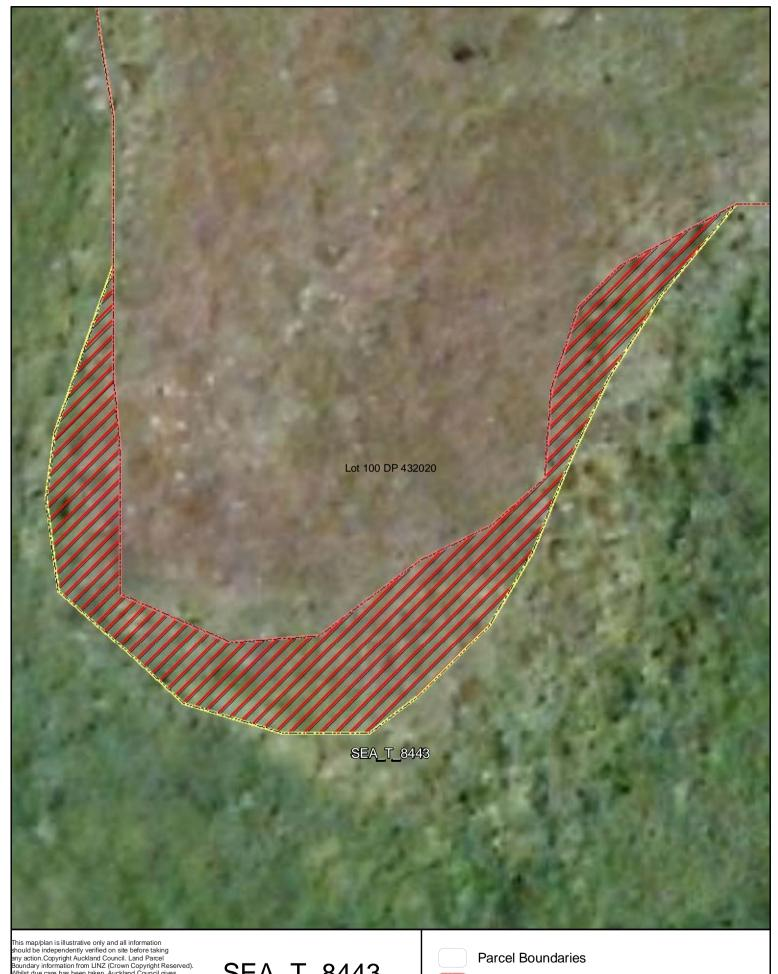
Parcel Boundaries

SEA Overlay - Notified Version

Proposed revised SEA boundary

SEA area recommended for exclusion





Date: October 2013

SEA_T_8443 Changes to SEA Overlay

SEA Overlay - Notified Version

Proposed revised SEA boundary

SEA area recommended for exclusion

Coast Boundary MHWS10