

Date: October 2013

SEA_T_3957

Changes to SEA Overlay

A4 @ 1:805

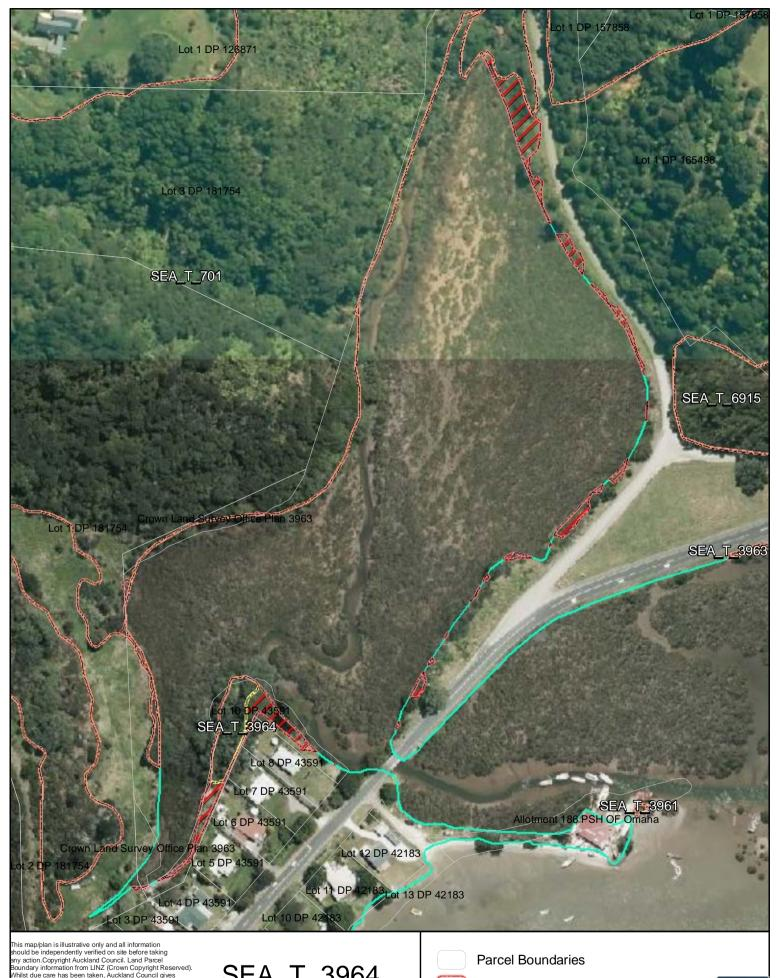
Parcel Boundaries

SEA Overlay - Notified Version

Proposed revised SEA boundary

SEA area recommended for exclusion





Date: October 2013

SEA_T_3964

Changes to SEA Overlay

A4 @ 1:1,902

SEA Overlay - Notified Version

Proposed revised SEA boundary

SEA area recommended for exclusion





Date: October 2013

SEA_T_4102

Changes to SEA Overlay

A4 @ 1:1,717

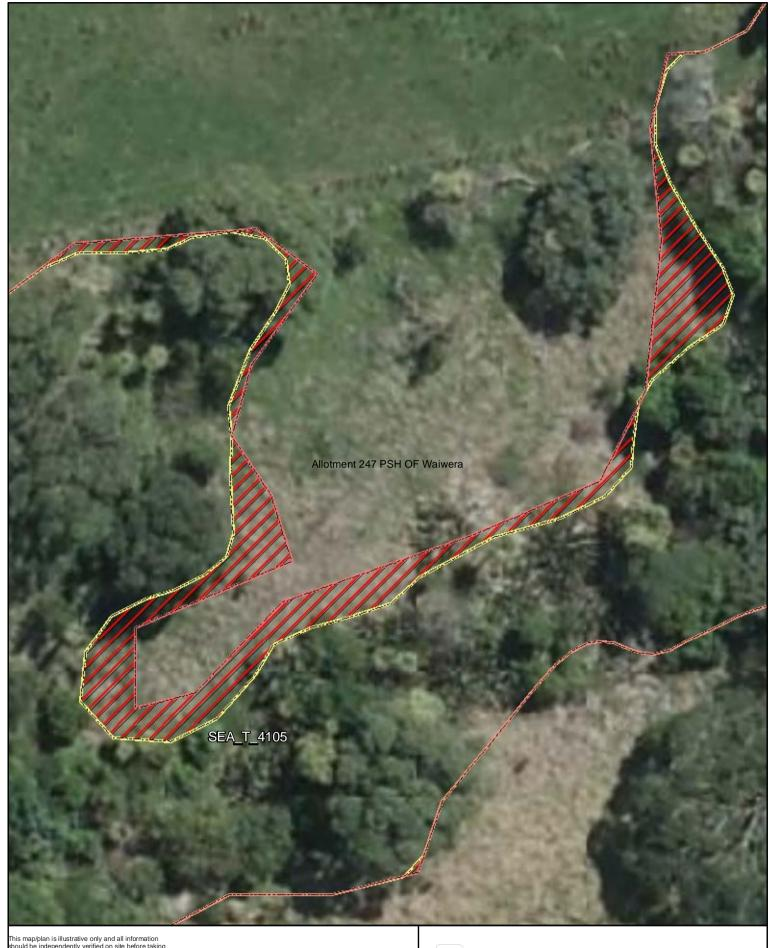
Parcel Boundaries

SEA Overlay - Notified Version

Proposed revised SEA boundary

SEA area recommended for exclusion





Date: October 2013

SEA_T_4105

Changes to SEA Overlay

A4 @ 1:203

Parcel Boundaries

SEA Overlay - Notified Version

Proposed revised SEA boundary

SEA area recommended for exclusion





Date: October 2013

SEA_T_4124

Changes to SEA Overlay

A4 @ 1:1,555


Parcel Boundaries

SEA Overlay - Notified Version

Proposed revised SEA boundary

SEA area recommended for exclusion





Date: October 2013

SEA_T_4126

Changes to SEA Overlay

A4 @ 1:435

Parcel Boundaries

SEA Overlay - Notified Version

Proposed revised SEA boundary

SEA area recommended for exclusion





Date: October 2013

SEA_T_4136

Changes to SEA Overlay


A4 @ 1:1,471

SEA Overlay - Notified Version

Proposed revised SEA boundary

SEA area recommended for exclusion





Date: October 2013

SEA_T_4139

Changes to SEA Overlay

A4 @ 1:382

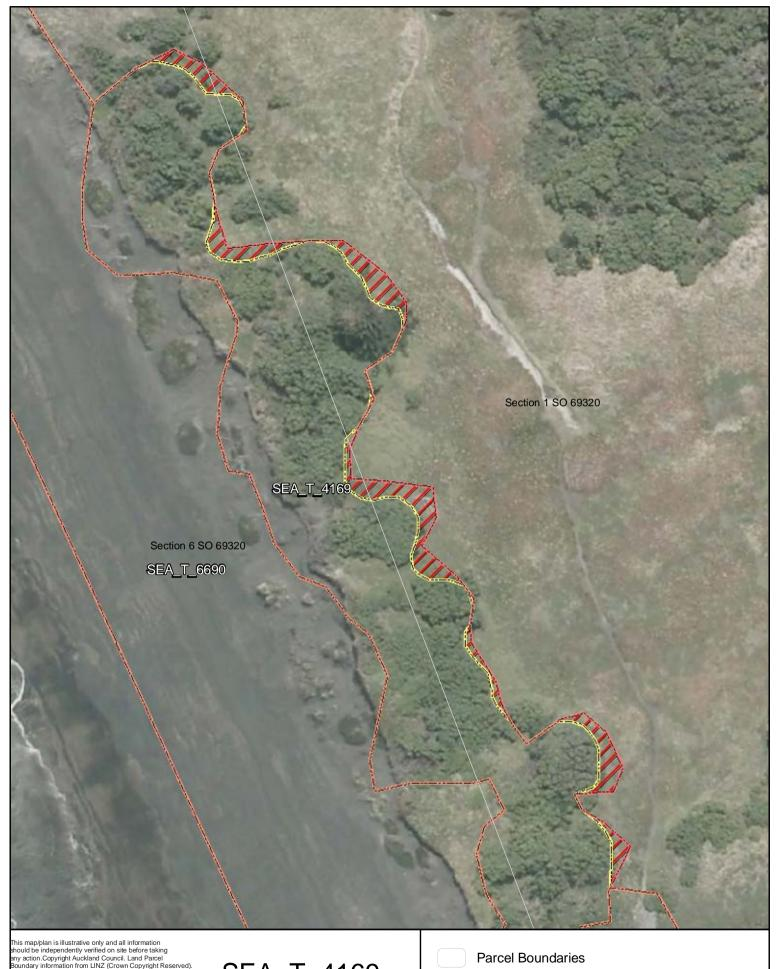
Parcel Boundaries

SEA Overlay - Notified Version

Proposed revised SEA boundary

SEA area recommended for exclusion





Date: October 2013

SEA_T_4169

Changes to SEA Overlay

A4 @ 1:497

SEA Overlay - Notified Version

Proposed revised SEA boundary

SEA area recommended for exclusion





Date: October 2013

SEA_T_4172

Changes to SEA Overlay

A4 @ 1:1,264

SEA Overlay - Notified Version

Proposed revised SEA boundary

SEA area recommended for exclusion





Date: October 2013

SEA_T_4180

Changes to SEA Overlay

A4 @ 1:993

Parcel Boundaries

SEA Overlay - Notified Version

Proposed revised SEA boundary

SEA area recommended for exclusion





Date: October 2013

SEA_T_4186

Changes to SEA Overlay

A4 @ 1:345

SEA Overlay - Notified Version

Proposed revised SEA boundary

SEA area recommended for exclusion





Date: October 2013


Changes to SEA Overlay

A4 @ 1:5,056

Proposed revised SEA boundary

SEA area recommended for exclusion





Date: October 2013

SEA_T_4193

Changes to SEA Overlay

A4 @ 1:689

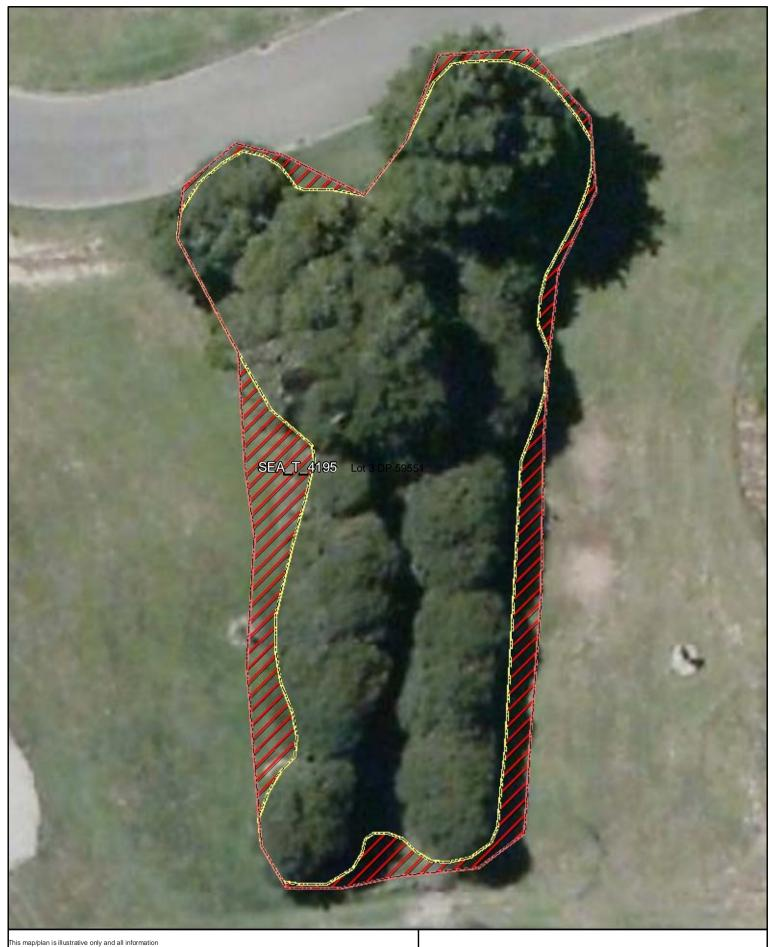
Parcel Boundaries

SEA Overlay - Notified Version

Proposed revised SEA boundary

SEA area recommended for exclusion





Date: October 2013

SEA_T_4195

Changes to SEA Overlay

A4 @ 1:243

Parcel Boundaries

SEA Overlay - Notified Version

, -----

Proposed revised SEA boundary

SEA area recommended for exclusion





Date: October 2013

SEA_T_4197

Changes to SEA Overlay

A4 @ 1:531


Parcel Boundaries

SEA Overlay - Notified Version

Proposed revised SEA boundary

SEA area recommended for exclusion





Date: October 2013


Changes to SEA Overlay

A4 @ 1:10,557

Proposed revised SEA boundary

SEA area recommended for exclusion





Date: October 2013

SEA_T_4214

Changes to SEA Overlay

A4 @ 1:2,241

Parcel Boundaries

SEA Overlay - Notified Version

Proposed revised SEA boundary

SEA area recommended for exclusion





Date: October 2013

SEA_T_4223

Changes to SEA Overlay

A4 @ 1:383

SEA Overlay - Notified Version

Proposed revised SEA boundary

SEA area recommended for exclusion





Date: October 2013

SEA_T_4227e

Changes to SEA Overlay

A4 @ 1:1,055

Parcel Boundaries

SEA Overlay - Notified Version

Proposed revised SEA boundary

SEA area recommended for exclusion





Date: October 2013

SEA_T_4237

Changes to SEA Overlay

A4 @ 1:3,810

Parcel Boundaries

SEA Overlay - Notified Version

Proposed revised SEA boundary

SEA area recommended for exclusion





Date: October 2013

SEA_T_4245a

Changes to SEA Overlay

A4 @ 1:364

Parcel Boundaries

SEA Overlay - Notified Version

Proposed revised SEA boundary

SEA area recommended for exclusion





Date: October 2013

SEA_T_4251

Changes to SEA Overlay

A4 @ 1:2,918

Parcel Boundaries

SEA Overlay - Notified Version

Proposed revised SEA boundary

SEA area recommended for exclusion





Date: October 2013

SEA_T_4254

Changes to SEA Overlay

A4 @ 1:1,064

Parcel Boundaries

SEA Overlay - Notified Version

Proposed revised SEA boundary

SEA area recommended for exclusion





Date: October 2013

SEA_T_4300

Changes to SEA Overlay

A4 @ 1:148

Parcel Boundaries

SEA Overlay - Notified Version

Proposed revised SEA boundary

SEA area recommended for exclusion





Date: October 2013

SEA_T_4311

Changes to SEA Overlay

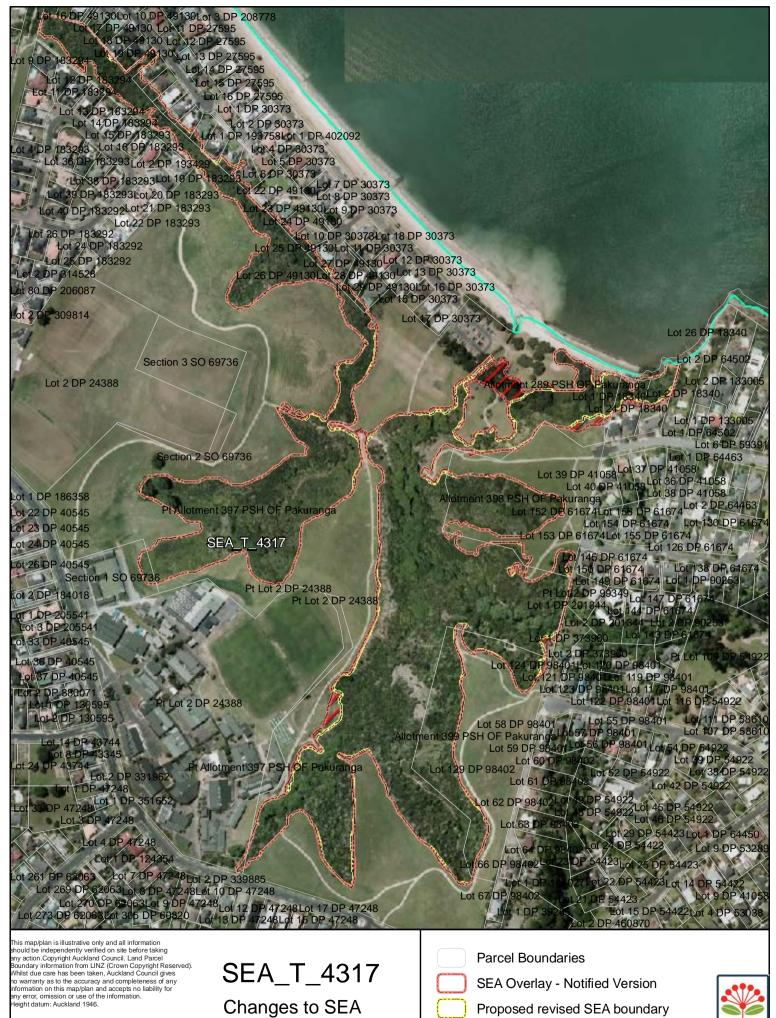
A4 @ 1:149

Parcel Boundaries

SEA Overlay - Notified Version

Proposed revised SEA boundary

SEA area recommended for exclusion



Overlay

A4 @ 1:4,688

Date: October 2013

SEA area recommended for exclusion





Counc

A4 @ 1:2,821

Date: October 2013



Counc

Date: October 2013 A4 @ 1:3,588



Date: October 2013

SEA_T_4347

Changes to SEA Overlay

A4 @ 1:524

Parcel Boundaries

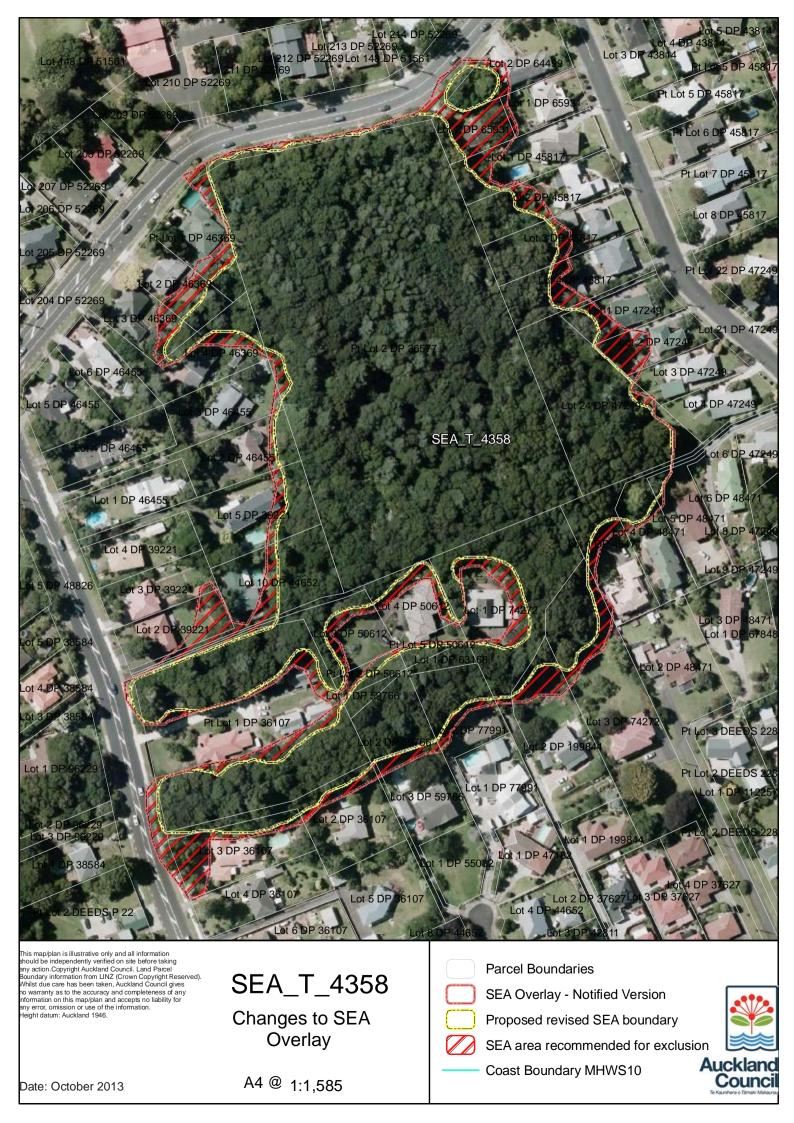
SEA Overlay - Notified Version

Proposed revised SEA boundary

SEA area recommended for exclusion











Date: October 2013

SEA_T_4362

Changes to SEA Overlay

A4 @ 1:852

Parcel Boundaries

SEA Overlay - Notified Version

Proposed revised SEA boundary

SEA area recommended for exclusion





Date: October 2013

SEA_T_4364

Changes to SEA Overlay

A4 @ 1:1,957

Parcel Boundaries

SEA Overlay - Notified Version

Proposed revised SEA boundary

SEA area recommended for exclusion





Date: October 2013

SEA_T_4366

Changes to SEA Overlay

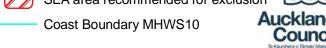
A4 @ 1:1,585

Parcel Boundaries

SEA Overlay - Notified Version

Proposed revised SEA boundary

SEA area recommended for exclusion





Date: October 2013

SEA_T_4367

Changes to SEA Overlay

A4 @ 1:664

Parcel Boundaries

SEA Overlay - Notified Version

Proposed revised SEA boundary

Proposed revised SEA boundary

SEA area recommended for exclusion





Date: October 2013

SEA_T_4368

Changes to SEA Overlay

A4 @ 1:2,096

Parcel Boundaries

SEA Overlay - Notified Version

Proposed revised SEA boundary

SEA area recommended for exclusion

Auckland Counci Coast Boundary MHWS10



Date: October 2013

SEA_T_4369

Changes to SEA Overlay

A4 @ 1:1,549

Parcel Boundaries

SEA Overlay - Notified Version

.

Proposed revised SEA boundary

SEA area recommended for exclusion





Date: October 2013

SEA_T_4370

Changes to SEA Overlay

A4 @ 1:656

Parcel Boundaries

SEA Overlay - Notified Version

_ _ . . .

Proposed revised SEA boundary

SEA area recommended for exclusion





Date: October 2013

SEA_T_4371

Changes to SEA Overlay

A4 @ 1:1,157

Parcel Boundaries

SEA Overlay - Notified Version

Proposed revised SEA boundary

SEA area recommended for exclusion





SEA_T_4373

Changes to SEA Overlay

A4 @ 1:737

Parcel Boundaries

SEA Overlay - Notified Version

Proposed revised SEA boundary

SEA area recommended for exclusion

Auckland Counci

Coast Boundary MHWS10

Date: October 2013



SEA_T_4378 Changes to SEA


Overlay

A4 @ 1:907

Parcel Boundaries

SEA Overlay - Notified Version
Proposed revised SEA boundary

SEA area recommended for exclusion



Date: October 2013

SEA_T_4382

Changes to SEA Overlay

A4 @ 1:589

Parcel Boundaries

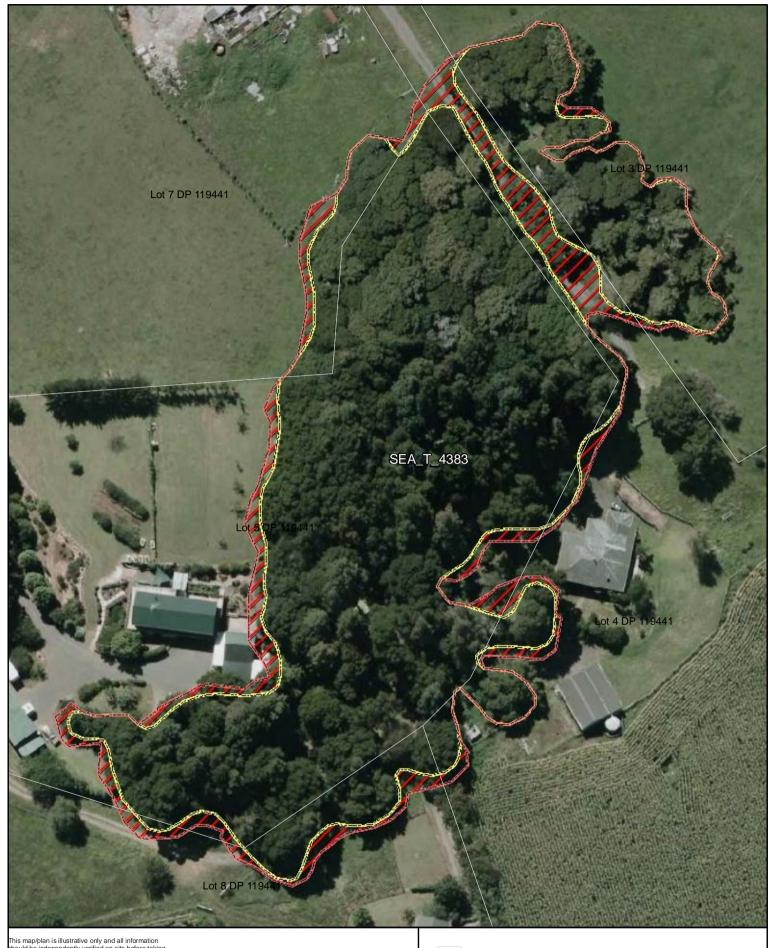
SEA Overlay - Notified Version

_

Proposed revised SEA boundary

SEA area recommended for exclusion





Date: October 2013

SEA_T_4383

Changes to SEA Overlay

A4 @ 1:910

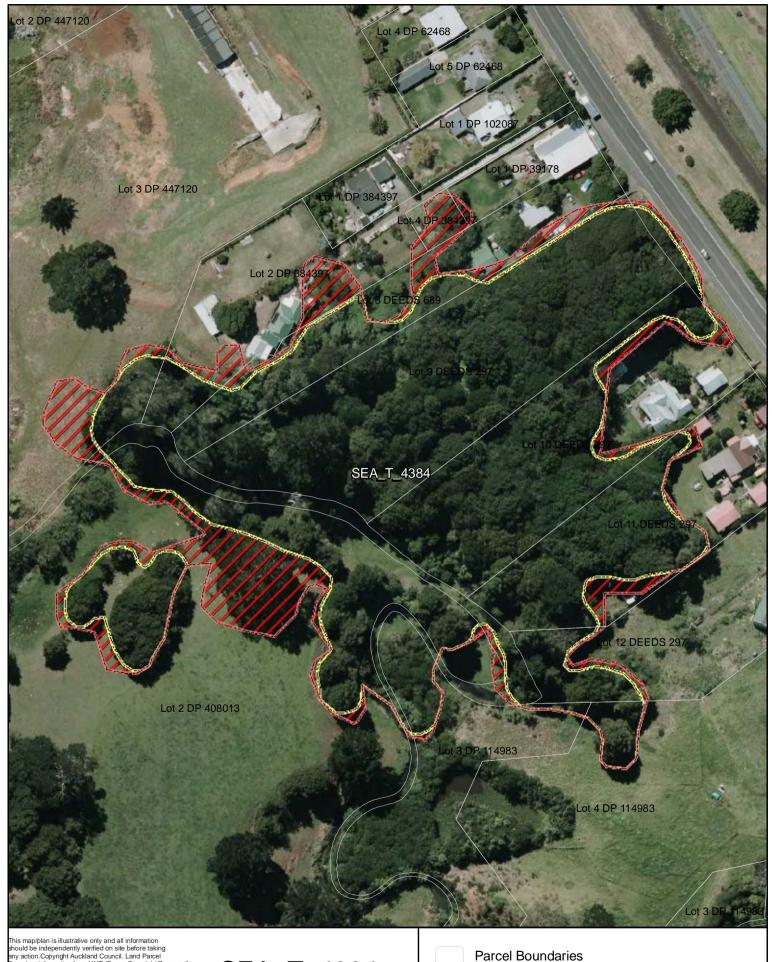
Parcel Boundaries

SEA Overlay - Notified Version

Proposed revised SEA boundary

SEA area recommended for exclusion





Date: October 2013

SEA_T_4384

Changes to SEA Overlay

A4 @ 1:1,338

SEA Overlay - Notified Version

Proposed revised SEA boundary

SEA area recommended for exclusion





Date: October 2013

SEA_T_4390

Changes to SEA Overlay

A4 @ 1:1,066

Parcel Boundaries

SEA Overlay - Notified Version

Proposed revised SEA boundary

SEA area recommended for exclusion





Date: October 2013

SEA_T_4391

Changes to SEA Overlay

A4 @ 1:1,224

SEA Overlay - Notified Version

_

Proposed revised SEA boundary

SEA area recommended for exclusion





Date: October 2013

SEA_T_4392

Changes to SEA Overlay

A4 @ 1:1,153

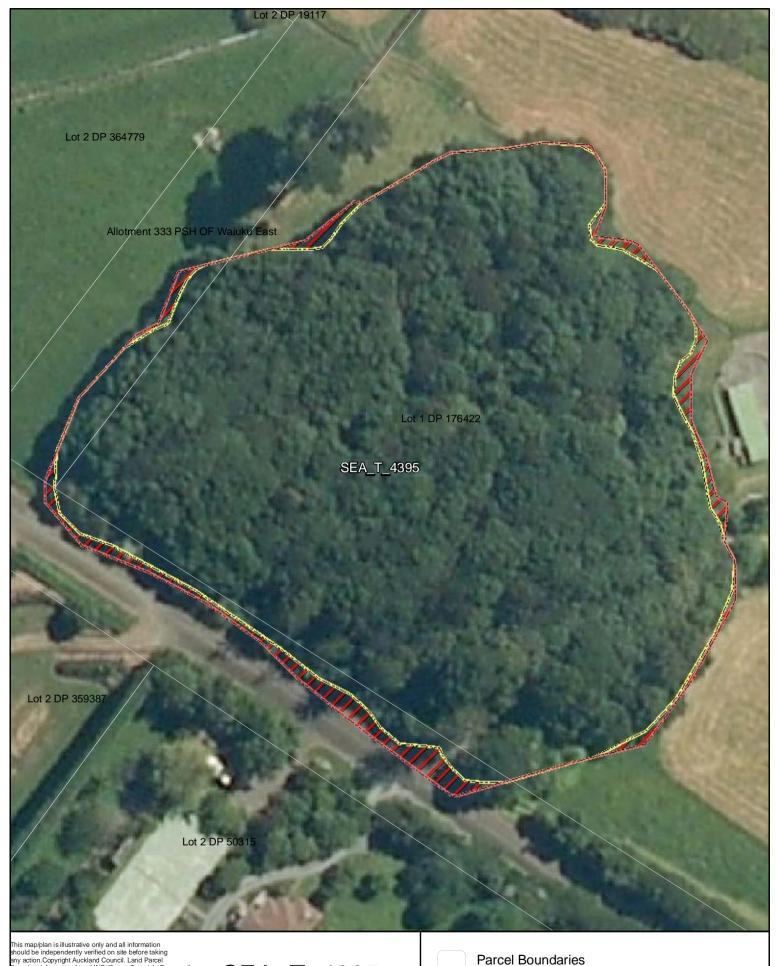
Parcel Boundaries

SEA Overlay - Notified Version

Proposed revised SEA boundary

SEA area recommended for exclusion





Date: October 2013

SEA_T_4395

Changes to SEA Overlay

A4 @ 1:821

SEA Overlay - Notified Version

Proposed revised SEA boundary

SEA area recommended for exclusion





Date: October 2013

SEA_T_4396

Changes to SEA Overlay

A4 @ 1:1,012

Parcel Boundaries

SEA Overlay - Notified Version

Proposed revised SEA boundary

SEA area recommended for exclusion





Date: October 2013

SEA_T_4399A

Changes to SEA Overlay

A4 @ 1:832

Parcel Boundaries

SEA Overlay - Notified Version

Proposed revised SEA boundary

SEA area recommended for exclusion

