

145 UPPER HARBOUR DRIVE (PART 6) BOUNDARY ADJUSTMENTS NATURAL CHARACTER ASSESSMENT - AUCKLAND REGION | JANUARY 2014

UNIT 101 (MAP 23) - NC boundary amended to follow edge of coastal slope and excludes clusters of housing along the ridgetop. NC boundary incorperates the whole mangrove intertidal area.

NOTE: COASTAL ENVIRONMENT LINE TO BE AMENDED TO FOLLOW THE SOUTH/WESTERN SIDE OF UPPER HARBOUR DRIVE OR TOP OF THE RIDGE - EXTENDS TO THE EDGE OF COASTAL INUNDATION LINE UP RIVER -



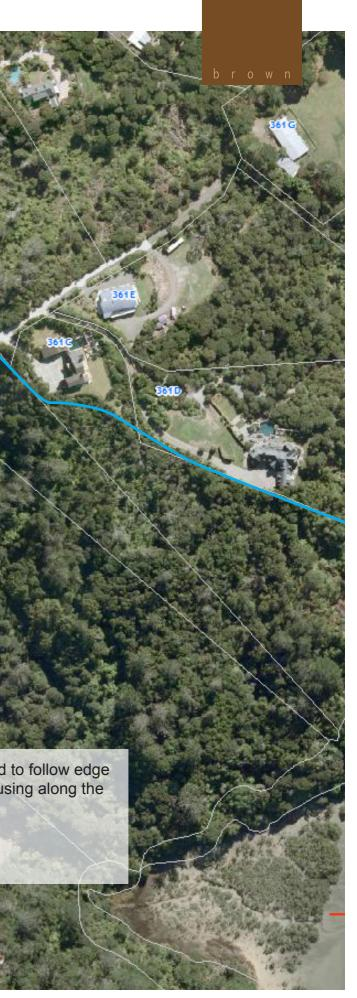
145 UPPER HARBOUR DRIVE (PART 7 BOUNDARY ADJUSTMENTS NATURAL CHARACTER ASSESSMENT - AUCKLAND REGION | JANUARY 2014



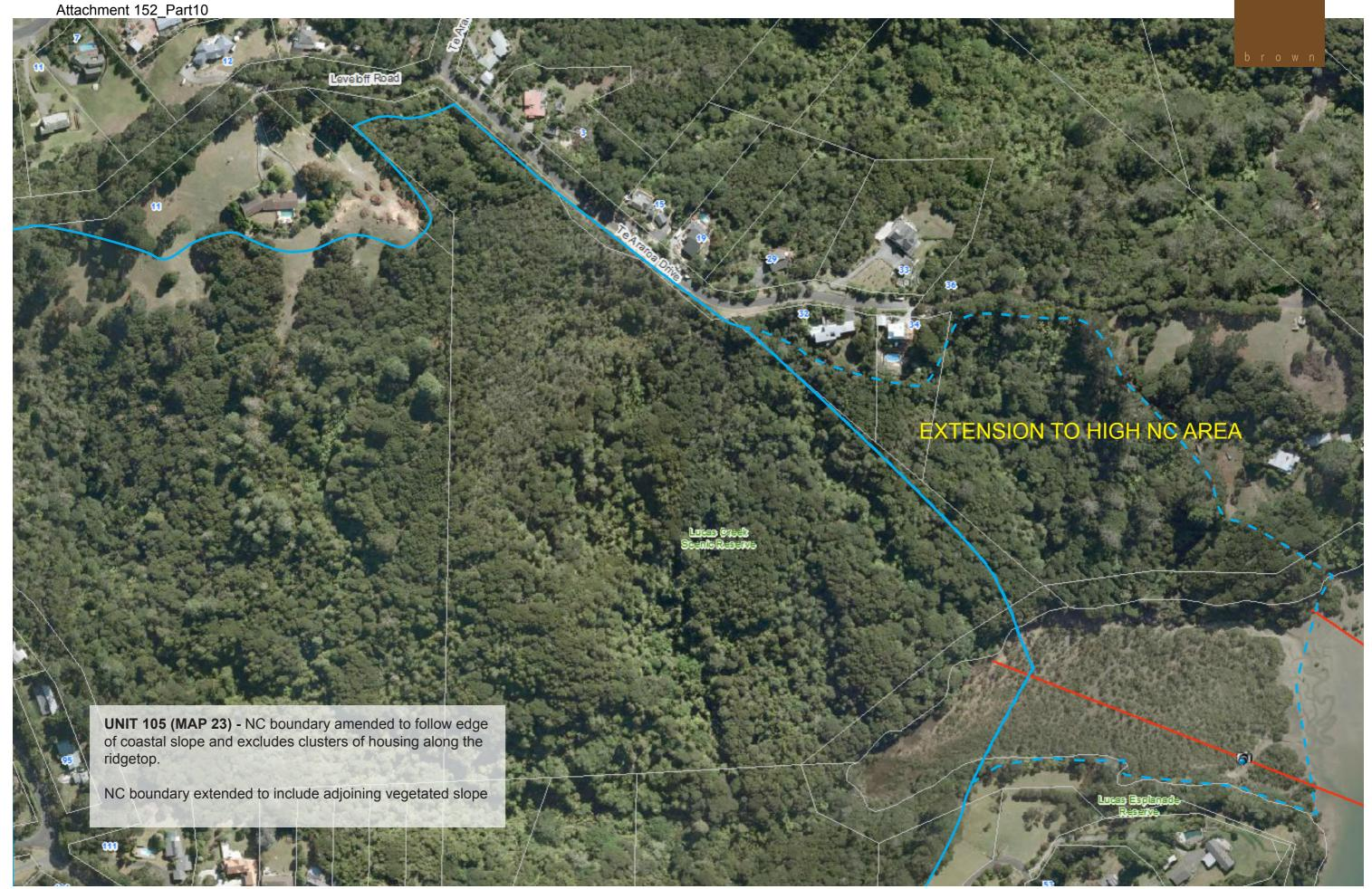
123 PAREMOREMO (PART 1) BOUNDARY ADJUSTMENTS NATURAL CHARACTER ASSESSMENT - AUCKLAND REGION | JANUARY 2014

eveloff Roa

UNIT 104 (MAP 23) - NC boundary amended to follow edge of coastal slope and excludes clusters of housing along the ridgetop



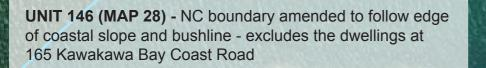
123 PAREMOREMO (PART 2) BOUNDARY ADJUSTMENTS NATURAL CHARACTER ASSESSMENT - AUCKLAND REGION | JANUARY 2014



123 PAREMOREMO (PART 3) BOUNDARY ADJUSTMENTS NATURAL CHARACTER ASSESSMENT - AUCKLAND REGION | JANUARY 2014



11A CALDER PLACE BOUNDARY ADJUSTMENTS NATURAL CHARACTER ASSESSMENT - AUCKLAND REGION | JANUARY 2014



kawahawa Roat Road Esplanade **IV**È 193R



*

165 KAWAKAWA BAY COAST ROAD (PART 1) BOUNDARY ADJUSTMENTS NATURAL CHARACTER ASSESSMENT - AUCKLAND REGION | JANUARY 2014