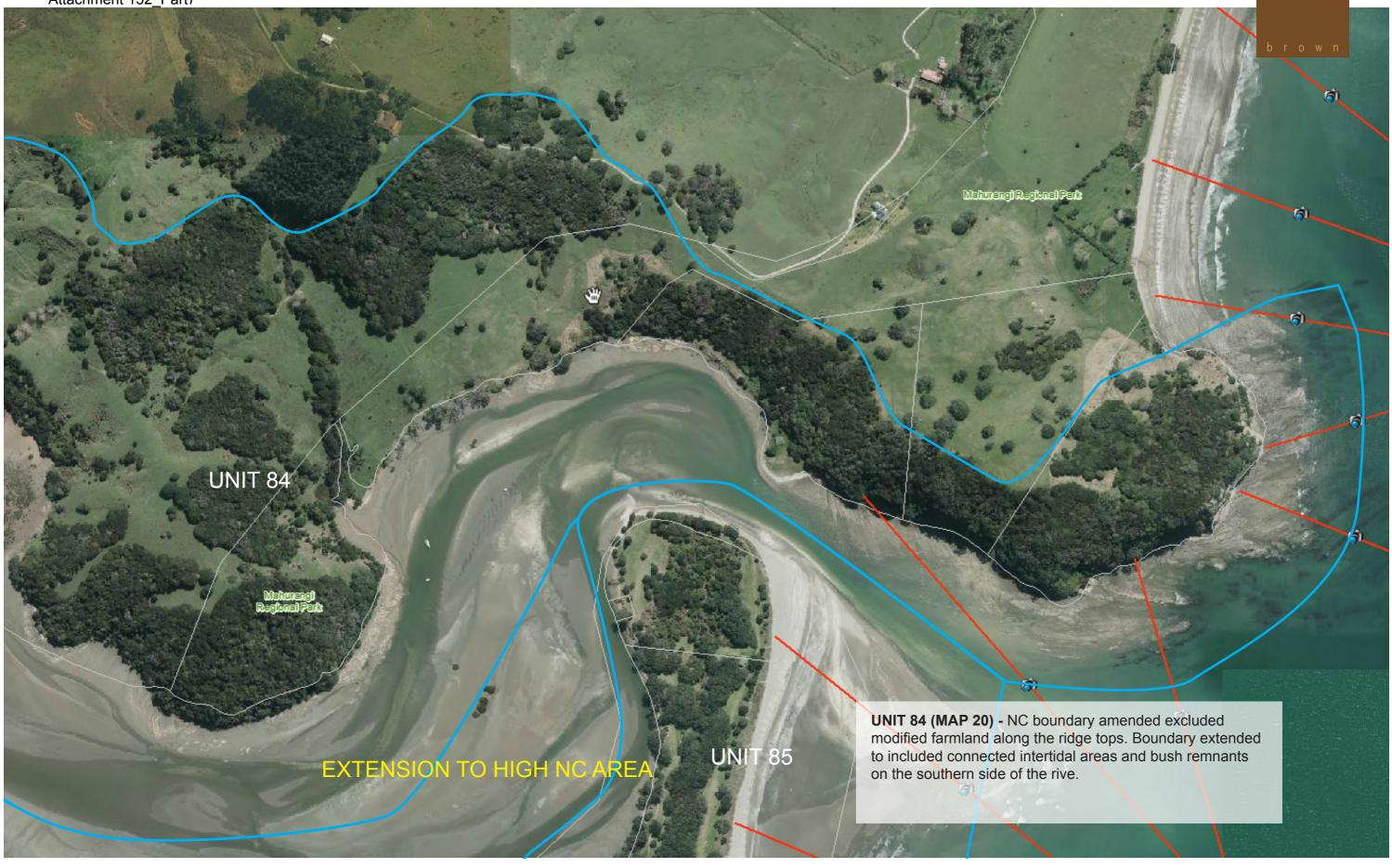
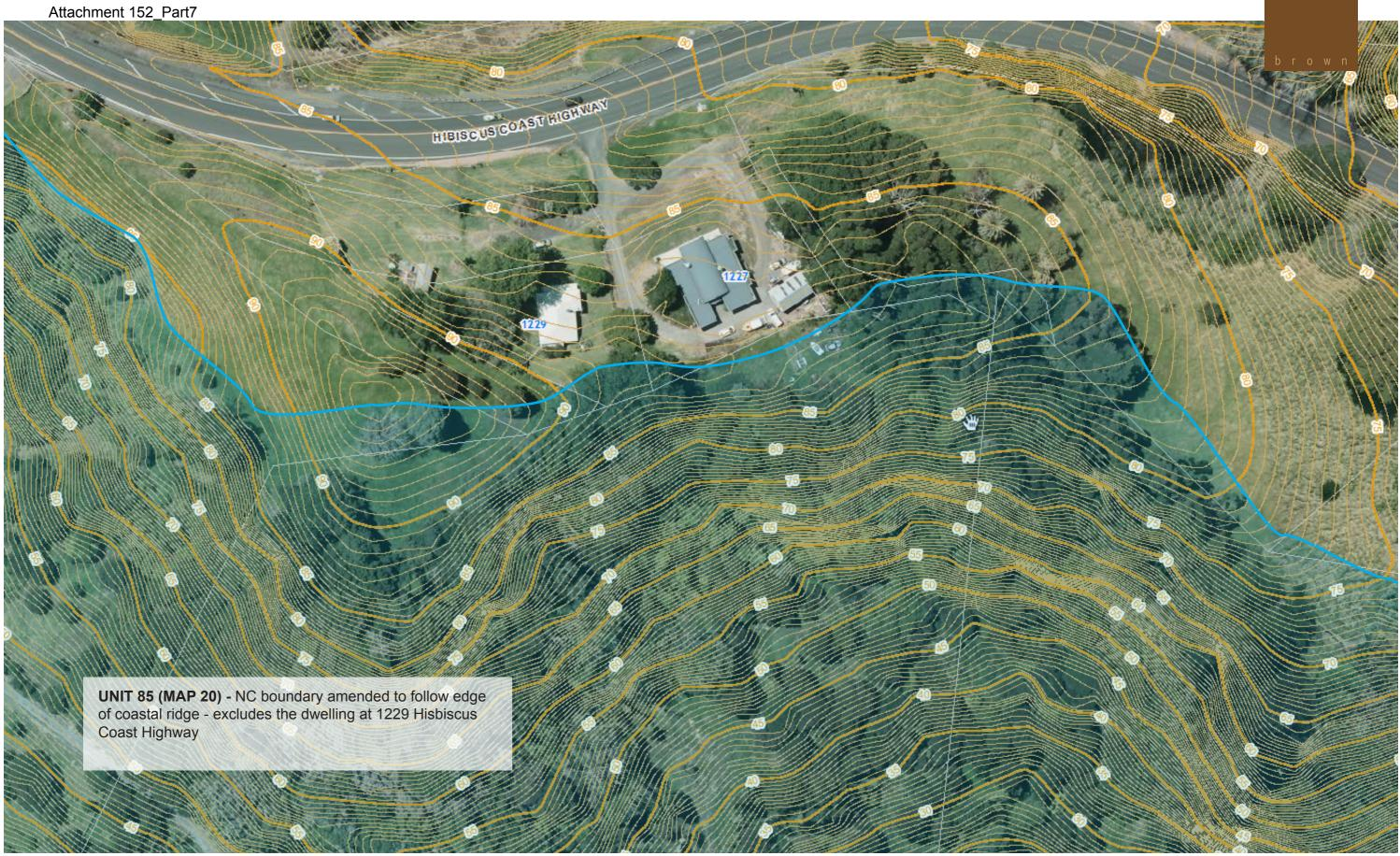



PUHOI BOUNDARY ADJUSTMENTS NATURAL CHARACTER ASSESSMENT - AUCKLAND REGION | JANUARY 2014




PUHOI BOUNDARY ADJUSTMENTS NATURAL CHARACTER ASSESSMENT - AUCKLAND REGION | JANUARY 2014



1229 HIBISCUS COAST HIGHWAY BOUNDARY ADJUSTMENTS NATURAL CHARACTER ASSESSMENT - AUCKLAND REGION | JANUARY 2014





27 FOWLER ACCESS ROAD BOUNDARY ADJUSTMENTS NATURAL CHARACTER ASSESSMENT - AUCKLAND REGION | JANUARY 2014



982 HIBISCUS COAST HIGHWAY BOUNDARY ADJUSTMENTS NATURAL CHARACTER ASSESSMENT - AUCKLAND REGION | JANUARY 2014


UNIT 87 (MAP 21) - NC boundary amended to follow edge of coastal ridge and bushline - excludes the dwelling and garden at 1132 Whangaparoa Road



1132 WHANGAPAROA ROAD BOUNDARY ADJUSTMENTS NATURAL CHARACTER ASSESSMENT - AUCKLAND REGION | JANUARY 2014



1172 WHANGAPAROA ROAD (PART 1) BOUNDARY ADJUSTMENTS NATURAL CHARACTER ASSESSMENT - AUCKLAND REGION | JANUARY 2014





NATURAL CHARACTER ASSESSMENT - AUCKLAND REGION | JANUARY 2014