UPPER WARE OUR DRIVE

UNIT 101 (MAP 23) - NC boundary amended to follow edge of coastal slope and excludes clusters of housing along the ridgetop

NOTE: COASTAL ENVIRONMENT LINE TO BE AMENDED TO FOLLOW THE SOUTH/WESTERN SIDE OF UPPER HARBOUR DRIVE OR TOP OF THE RIDGE

145 UPPER HARBOUR DRIVE (PART 1) BOUNDARY ADJUSTMENTS NATURAL CHARACTER ASSESSMENT - AUCKLAND REGION | JANUARY 2014



UNIT 101 (MAP 23) - NC boundary amended to follow edge of coastal slope and excludes clusters of housing along the ridgetop

NOTE: COASTAL ENVIRONMENT LINE TO BE AMENDED TO FOLLOW THE SOUTH/WESTERN SIDE OF UPPER HARBOUR DRIVE OR TOP OF THE RIDGE

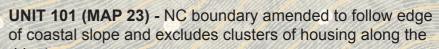


145 UPPER HARBOUR DRIVE (PART 2) BOUNDARY ADJUSTMENTS NATURAL CHARACTER ASSESSMENT - AUCKLAND REGION | JANUARY 2014

ridgetop

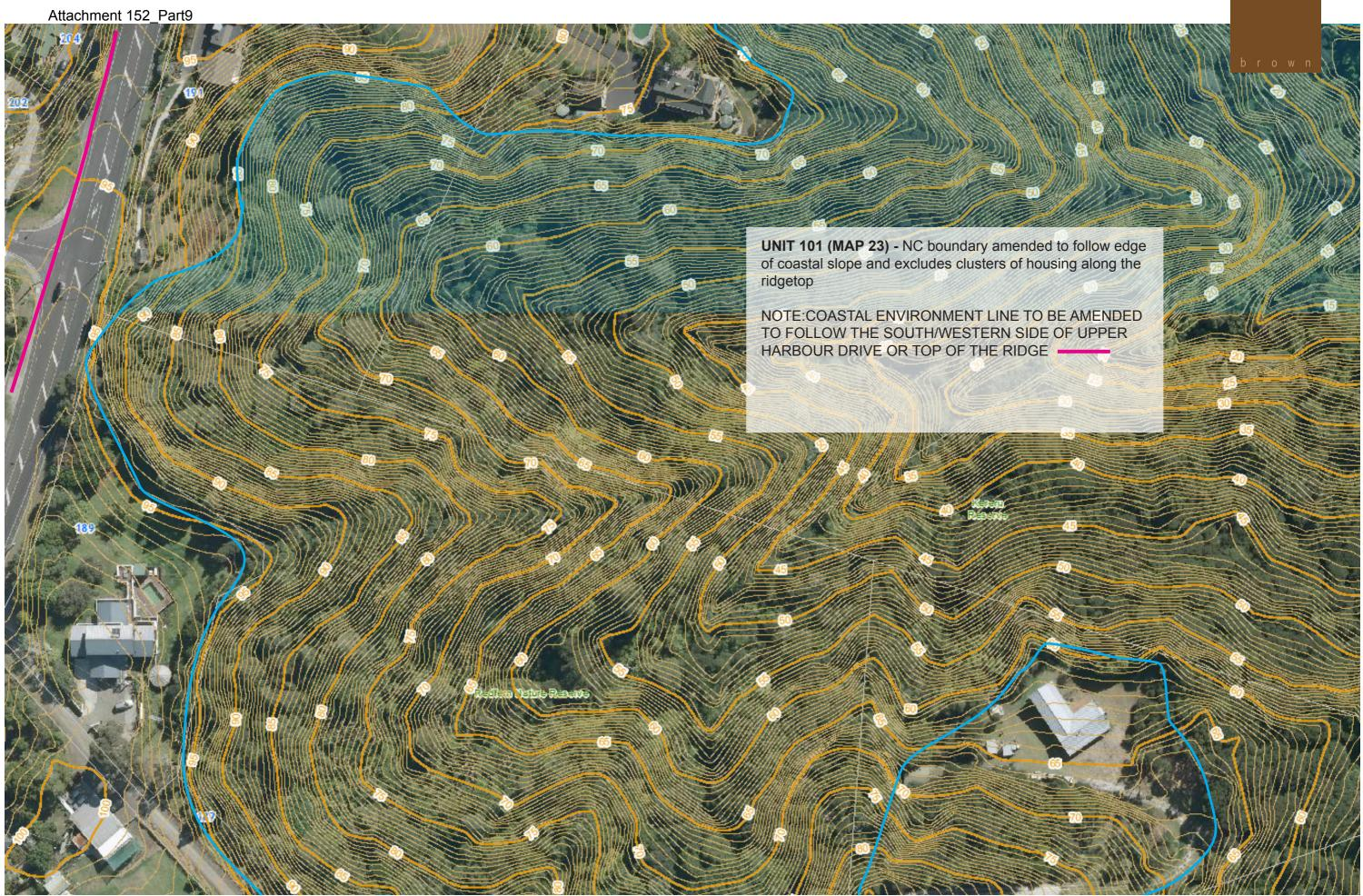
HARBOUR DRIVE.





NOTE: COASTAL ENVIRONMENT LINE TO BE AMENDED TO FOLLOW THE SOUTH/WESTERN SIDE OF UPPER


145 UPPER HARBOUR DRIVE (PART 3) BOUNDARY ADJUSTMENTS NATURAL CHARACTER ASSESSMENT - AUCKLAND REGION | JANUARY 2014



145 UPPER HARBOUR DRIVE (PART 4) BOUNDARY ADJUSTMENTS NATURAL CHARACTER ASSESSMENT - AUCKLAND REGION | JANUARY 2014 AS STANDING OF

UNIT 101 (MAP 23) - NC boundary amended to follow edge of coastal slope and excludes clusters of housing along the ridgetop

NOTE: COASTAL ENVIRONMENT LINE TO BE AMENDED TO FOLLOW THE SOUTH/WESTERN SIDE OF UPPER HARBOUR DRIVE OR TOP OF THE RIDGE



145 UPPER HARBOUR DRIVE (PART 5) BOUNDARY ADJUSTMENTS NATURAL CHARACTER ASSESSMENT - AUCKLAND REGION | JANUARY 2014