



Funding Area maps

Contributions Policy 2022 Variation A



June 2023, Version 1.2



Contribution Policy 2022 Variation A Funding Area Maps

Map 1: Price heat map

Map 2: Community Infrastructure Local

Map 3: Community Infrastructure Sub Regional

Map 4: Reserve Acquisitions Local

Map 5: Reserve Acquisitions Sub Regional

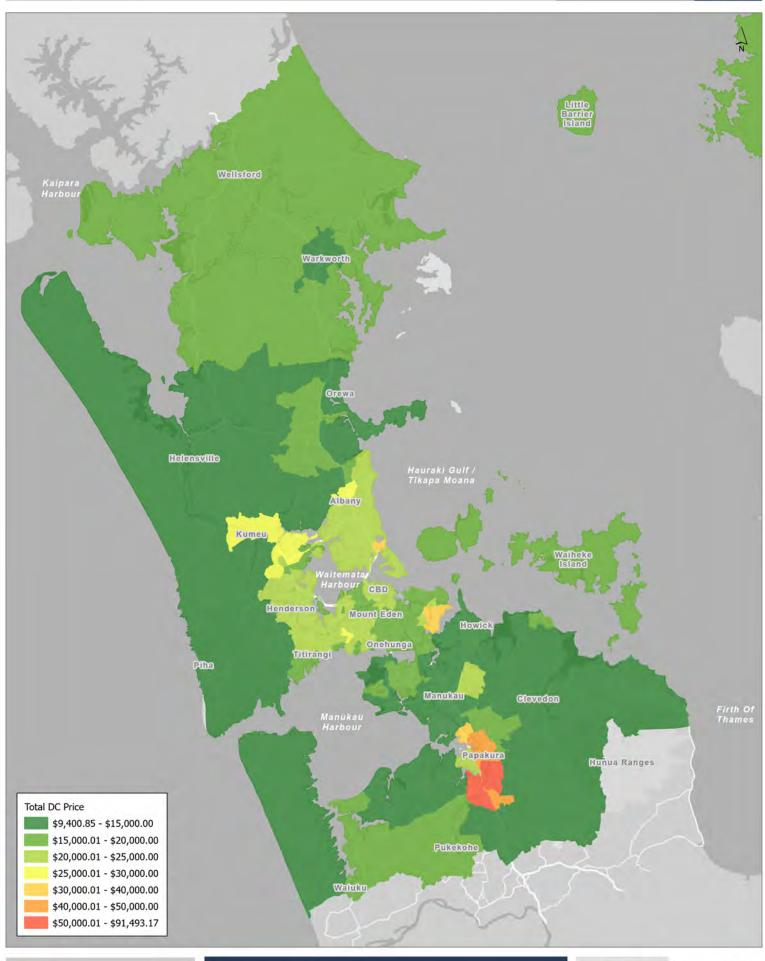
Map 6: Reserve Development Local

Map 7: Stormwater Local

Map 8: Stormwater Sub Regional

Map 9: Transport Local

Map 10: Transport - Sub Regional



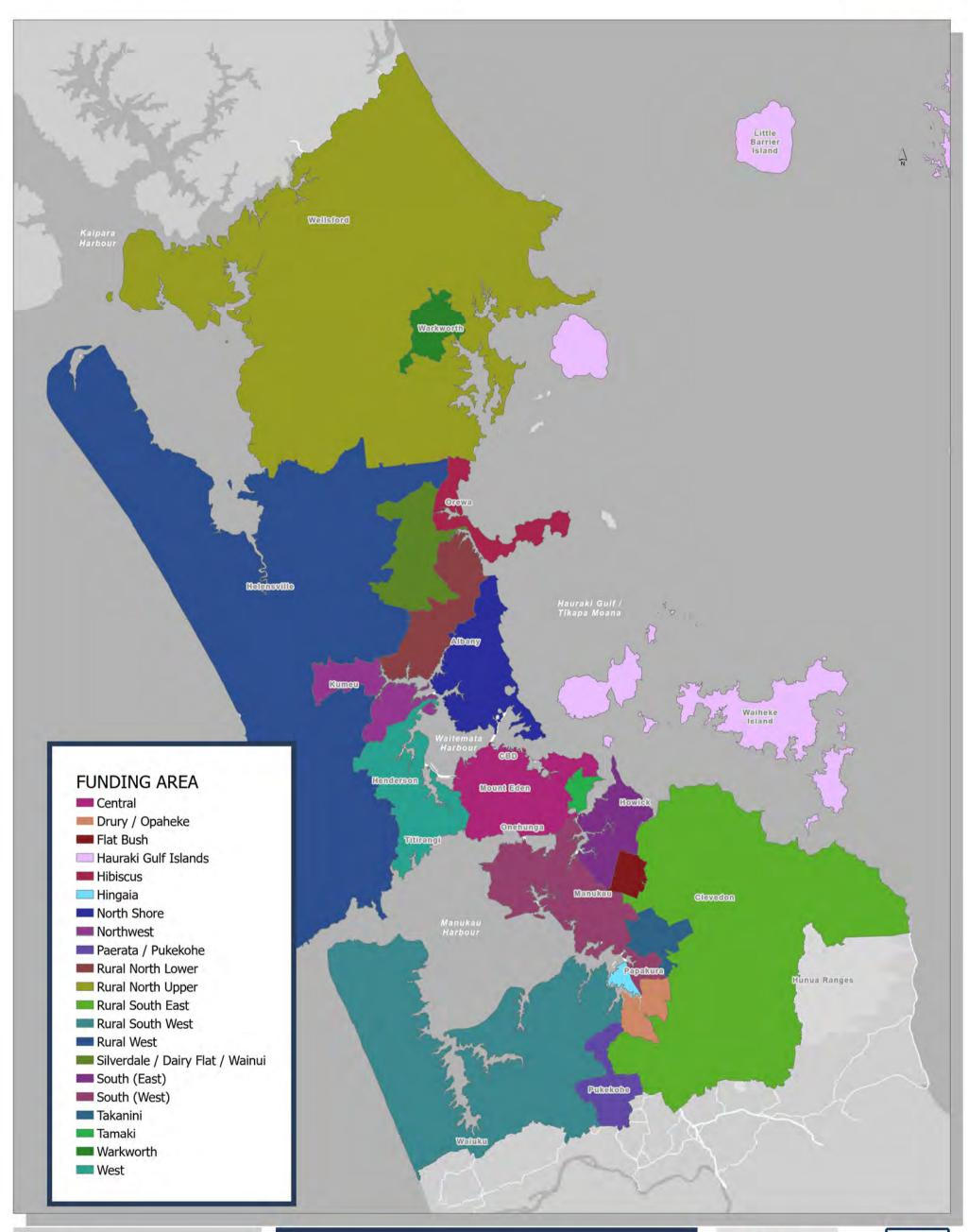
DISCIAIMER

This map/pikin is disastance only and all information should be independently verified on site before taking any action. Engayight Auckland Council: Land Parcel Boundary information from TINZ (Crown Copyright Reserved). Whilst due zare has been taken, Auckland Council gives no warranty as to the accuracy and plan completeness of any information on this map/pikin and accepts no liability for any error, principle or the completeness of the property of the pro

Cost per MSM zone Contributions Policy 2022 Variation A







DISCLAIMER:

This map/plan is illustrative only and all information should be independently verified on site before taking any action. Copyright Auckland Council. Land Parcel Boundary information from LINZ (Crown Copyright Reserved). Whilst due care has been taken, Auckland Council gives no warranty as to the accuracy and plan completeness of any information on this map/plan and accepts no liability for any error, omission or use of the information. Height datum: Auckland 1946.

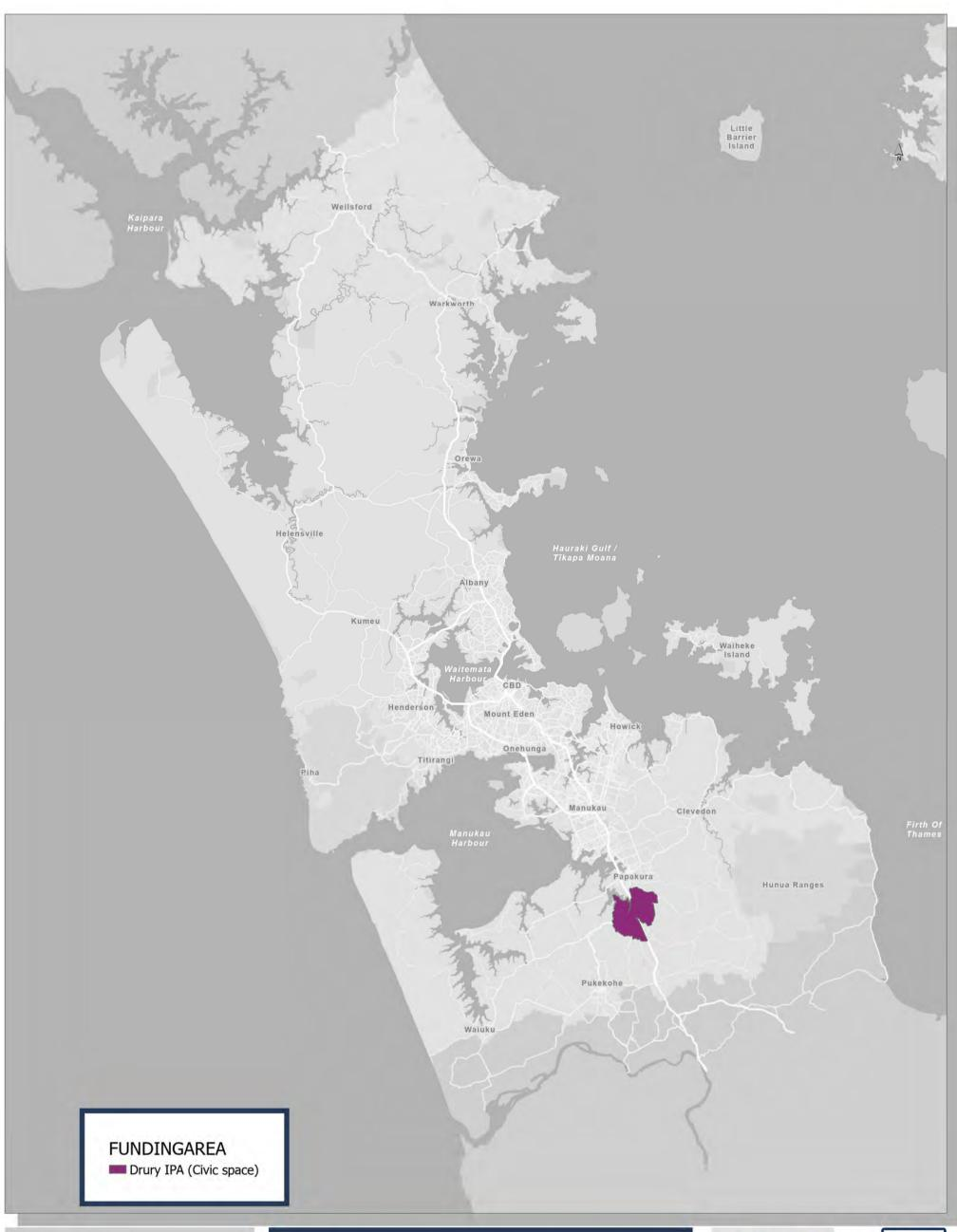
Local Community Infrastructure Contributions Policy 2022 Variation A





1:412,851





DISCLAIMER:

This map/plan is illustrative only and all information should be independently verified on site before taking any action. Copyright Auckland Council. Land Parcel Boundary information from LINZ (Crown Copyright Reserved). Whilst due care has been taken, Auckland Council gives no warranty as to the accuracy and plan completeness of any information on this map/plan and accepts no liability for any error, omission or use of the information. Height datum: Auckland 1946.

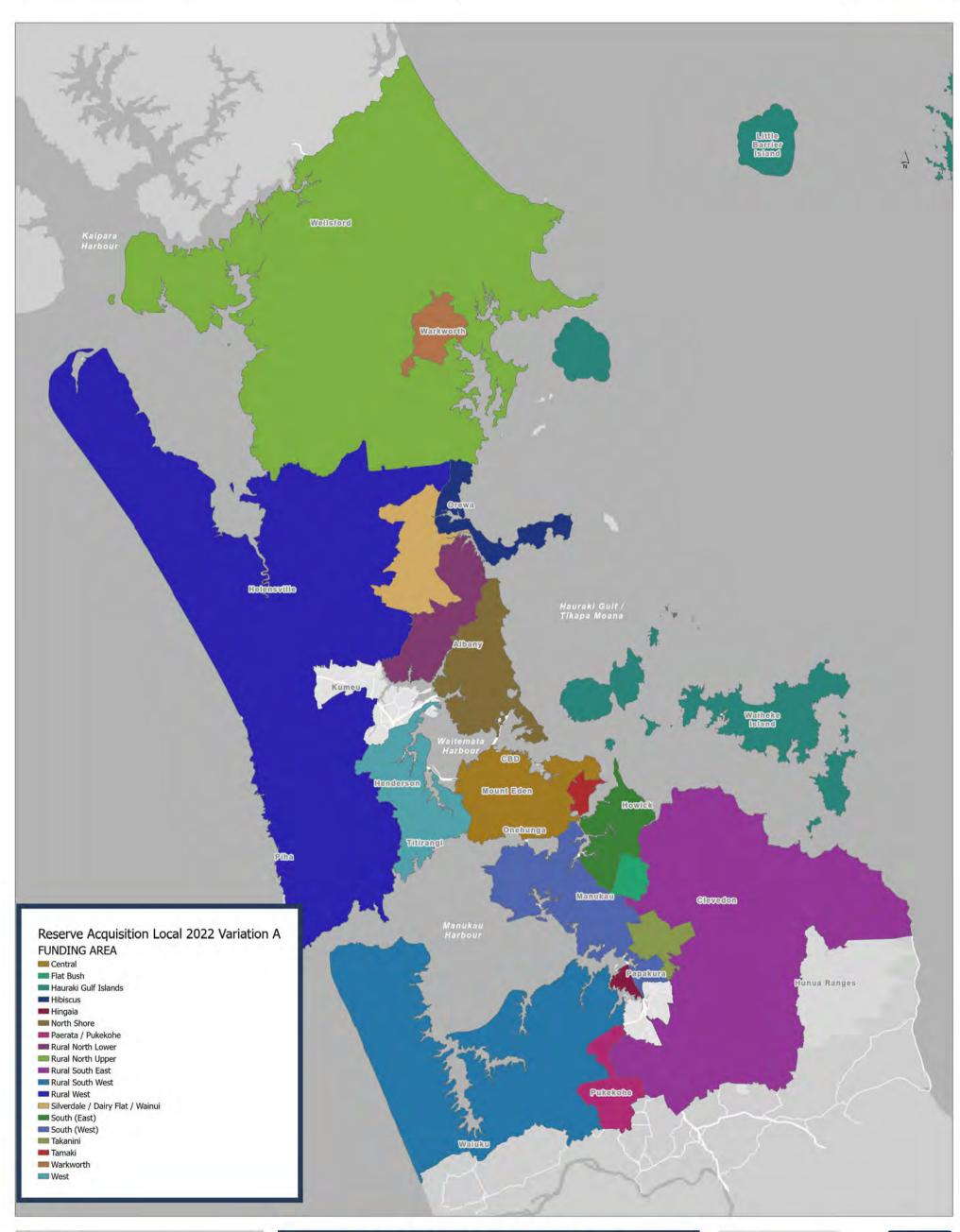
Sub Regional Community Infrastructure Contributions Policy 2022 Variation A





= 1:464,748





DISCLAIMER:

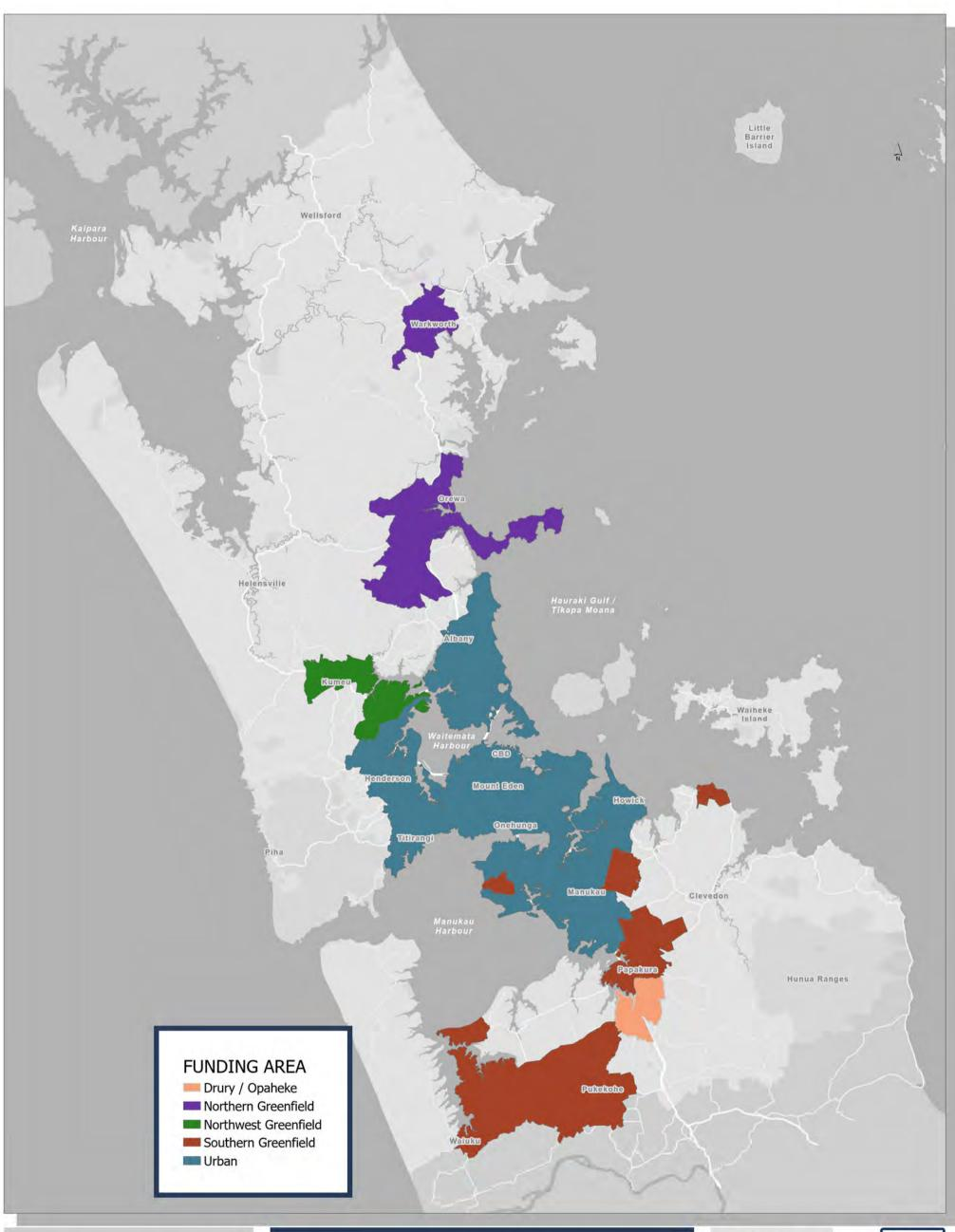
This map/plan is illustrative only and all information should be independently verified on site before taking any action. Copyright Auckland Council. Land Parcel Boundary information from LINZ (Crown Copyright Reserved). Whilst due care has been taken, Auckland Council gives no warranty as to the accuracy and plan completeness of any information on this map/plan and accepts no liability for any error, omission or use of the information. Height datum: Auckland 1946.

Local Reserve Acquisition
Contributions Policy 2022 Variation A



Scale @ A3 = 1:412,851





DISCLAIMER:

This map/plan is illustrative only and all information should be independently verified on site before taking any action. Copyright Auckland Council. Land Parcel Boundary information from LINZ (Crown Copyright Reserved). Whilst due care has been taken, Auckland Council gives no warranty as to the accuracy and plan completeness of any information on this map/plan and accepts no liability for any error, omission or use of the information. Height datum: Auckland 1946.

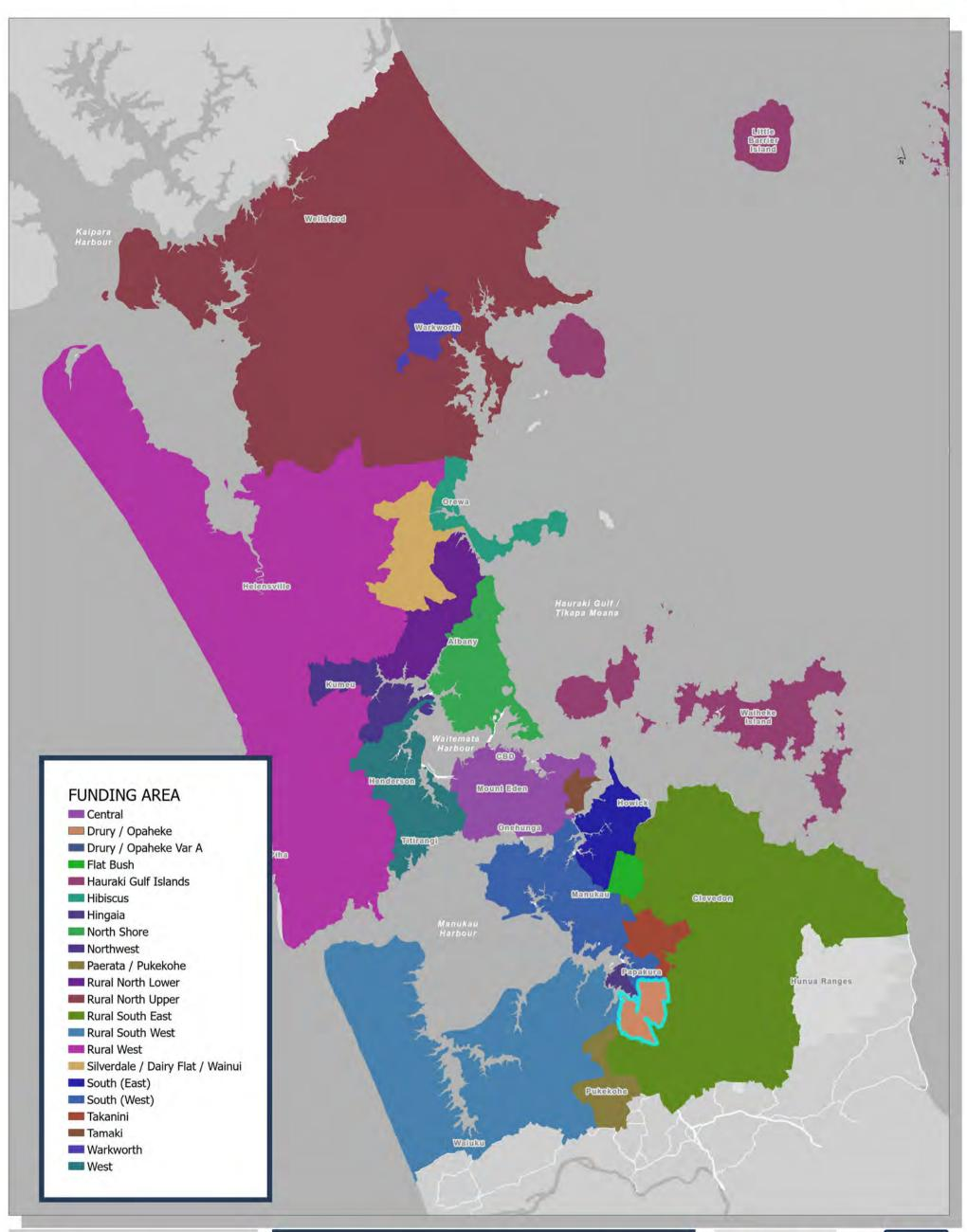
Sub Regional Reserve Acquisition Contributions Policy 2022 Variation A





= 1:412,851





DISCLAIMER:

This map/plan is illustrative only and all information should be independently verified on site before taking any action. Copyright Auckland Council. Land Parcel Boundary information from LINZ (Crown Copyright Reserved). Whilst due care has been taken, Auckland Council gives no warranty as to the accuracy and plan completeness of any information on this map/plan and accepts no liability for any error, omission or use of the information. Height datum: Auckland 1946.

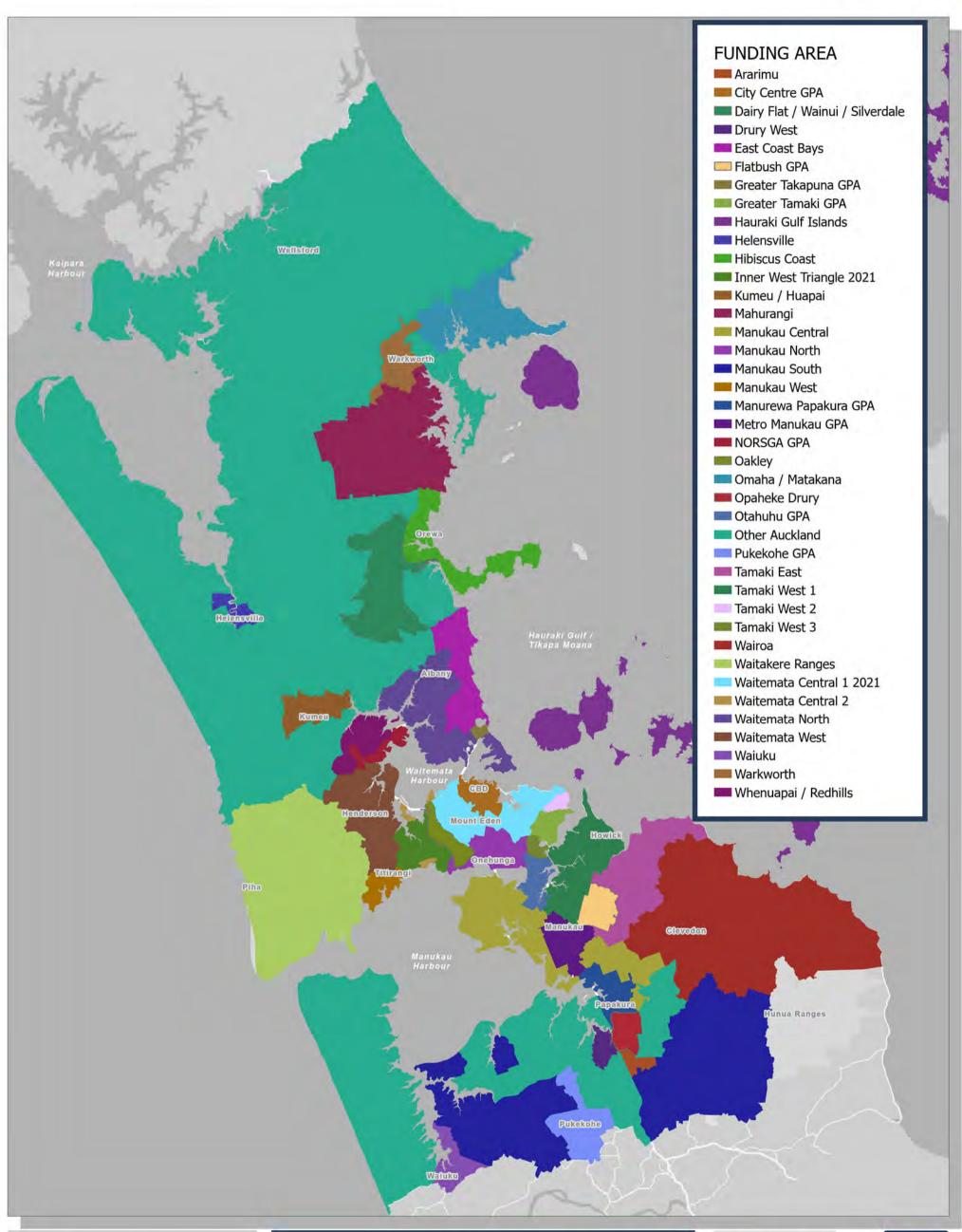
Local Reserve Development Contributions Policy 2022 Variation A



Scale @ A3

= 1:412,851





DISCLAIMER:

This map/plan is illustrative only and all information should be independently verified on site before taking any action. Copyright Auckland Council. Land Parcel Boundary information from LINZ (Crown Copyright Reserved). Whilst due care has been taken, Auckland Council gives no warranty as to the accuracy and plan completeness of any information on this map/plan and accepts no liability for any error, omission or use of the information. Height datum: Auckland 1946.

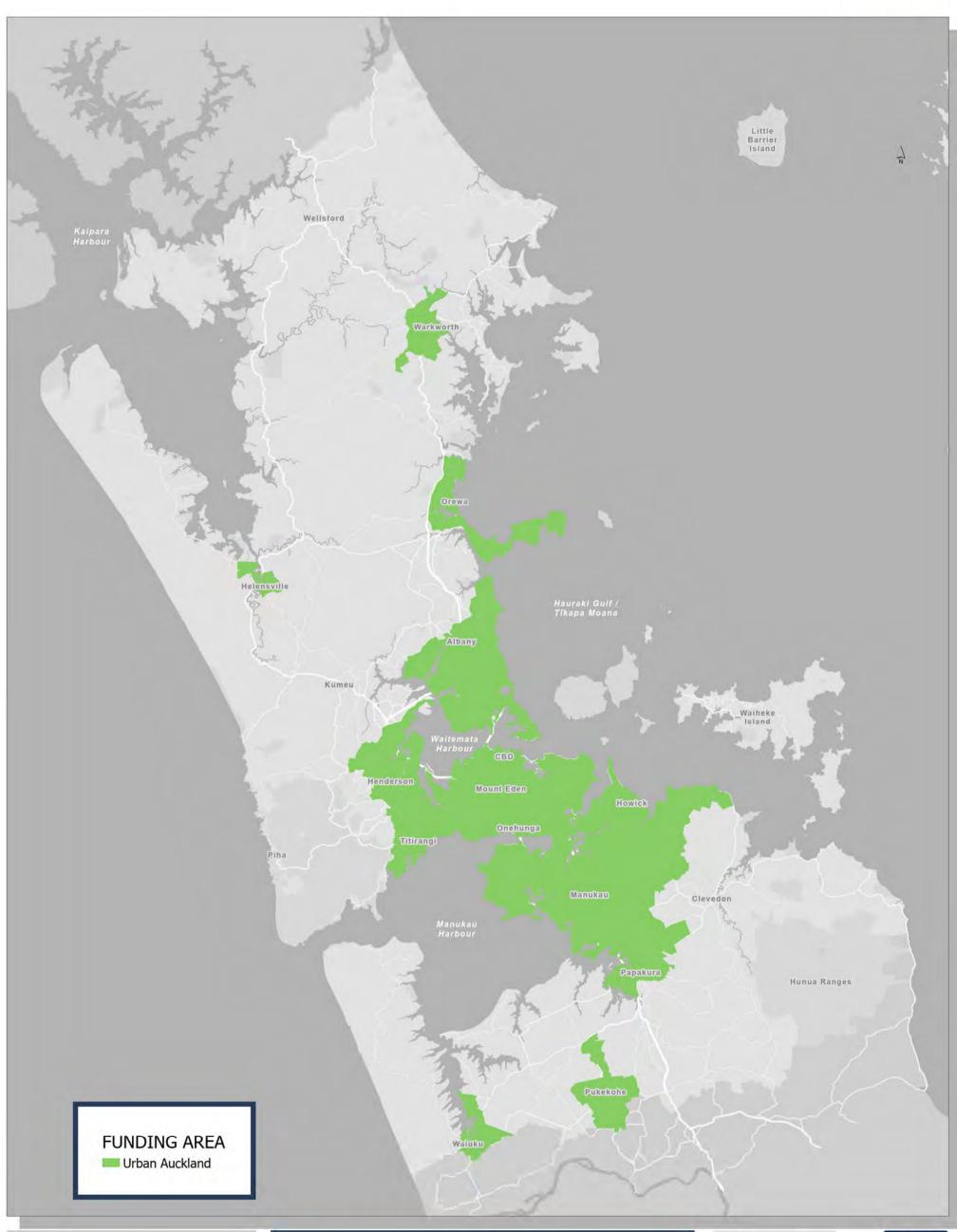
Local Stormwater
Contributions Policy 2022 Variation A

0 2,5005,0007,500 Meters

Scale @ A3

= 1:412,851





DISCLAIMER:

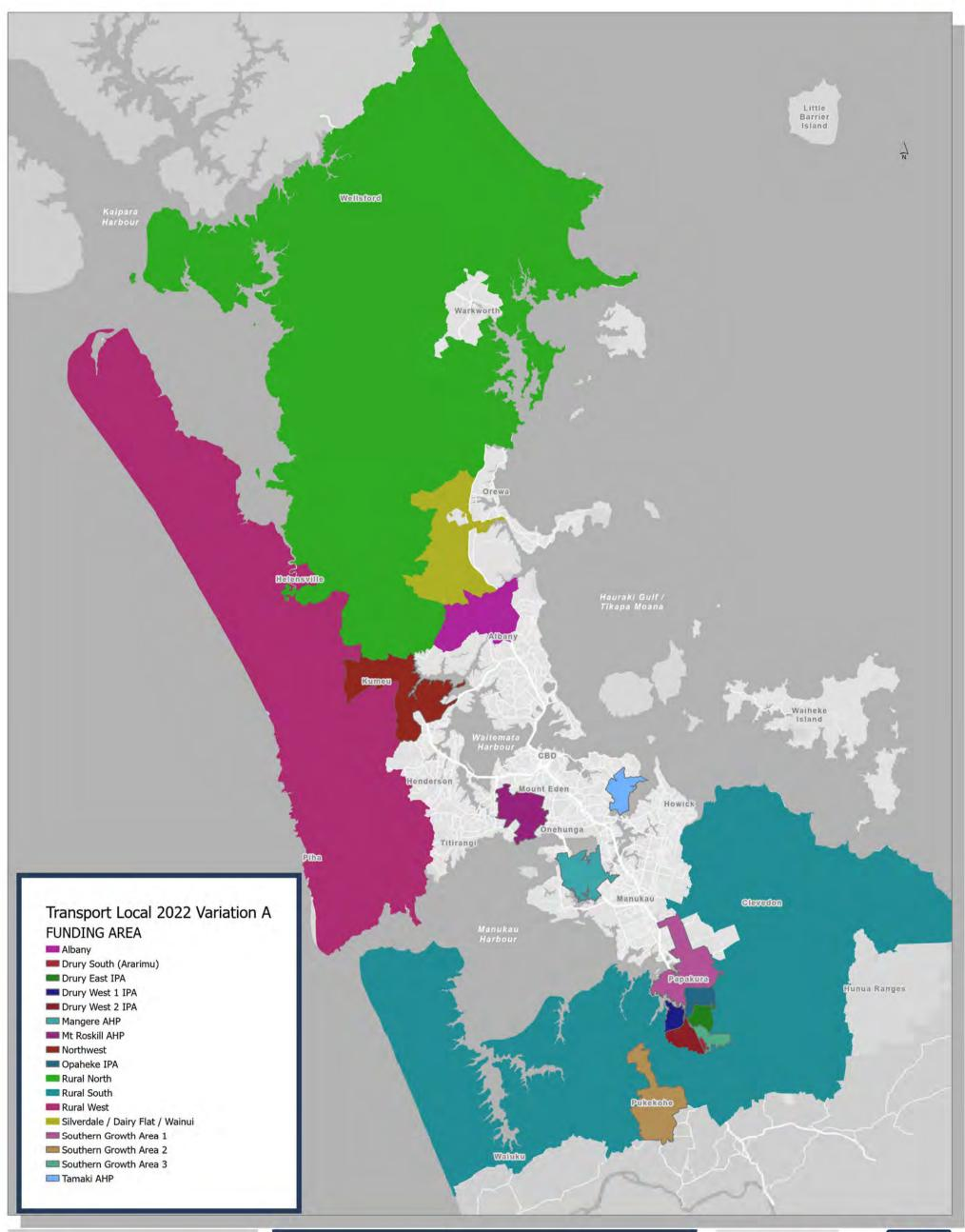
This map/plan is illustrative only and all information should be independently verified on site before taking any action. Copyright Auckland Council. Land Parcel Boundary information from LINZ (Crown Copyright Reserved). Whilst due care has been taken, Auckland Council gives no warranty as to the accuracy and plan completeness of any information on this map/plan and accepts no liability for any error, omission or use of the information. Height datum: Auckland 1946.

Sub Regional Stormwater Contributions Policy 2022 Variation A









DISCLAIMER:

This map/plan is illustrative only and all information should be independently verified on site before taking any action. Copyright Auckland Council. Land Parcel Boundary information from LINZ (Crown Copyright Reserved). Whilst due care has been taken, Auckland Council gives no warranty as to the accuracy and plan completeness of any information on this map/plan and accepts no liability for any error, omission or use of the information. Height datum: Auckland 1946.

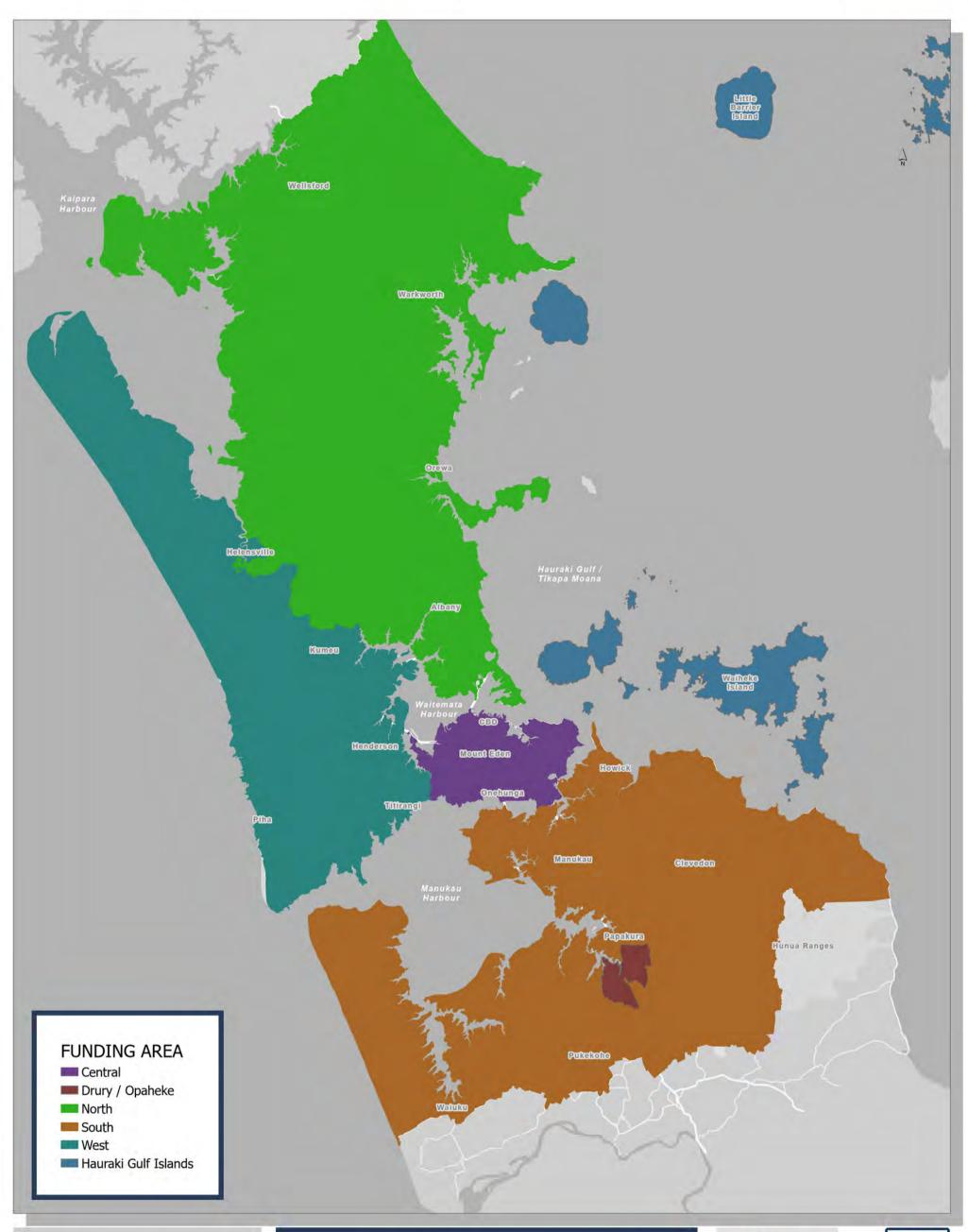
Local Transport
Contributions Policy 2022 Variation A



Scale @ A3 = 1:400,000



Auckland Council Мар



This map/plan is illustrative only and all information should be independently verified on site before taking any action. Copyright Auckland Council. Land Parcel Boundary information from LINZ (Crown Copyright Reserved). Whilst due care has been taken, Auckland Council gives no warranty as to the accuracy and plan completeness of any information on this map/plan and accepts no liability for any error, omission or use of the information. Height datum: Auckland 1946.

Sub Regional Transport Contributions Policy 2022 Variation A



Scale @ A3



